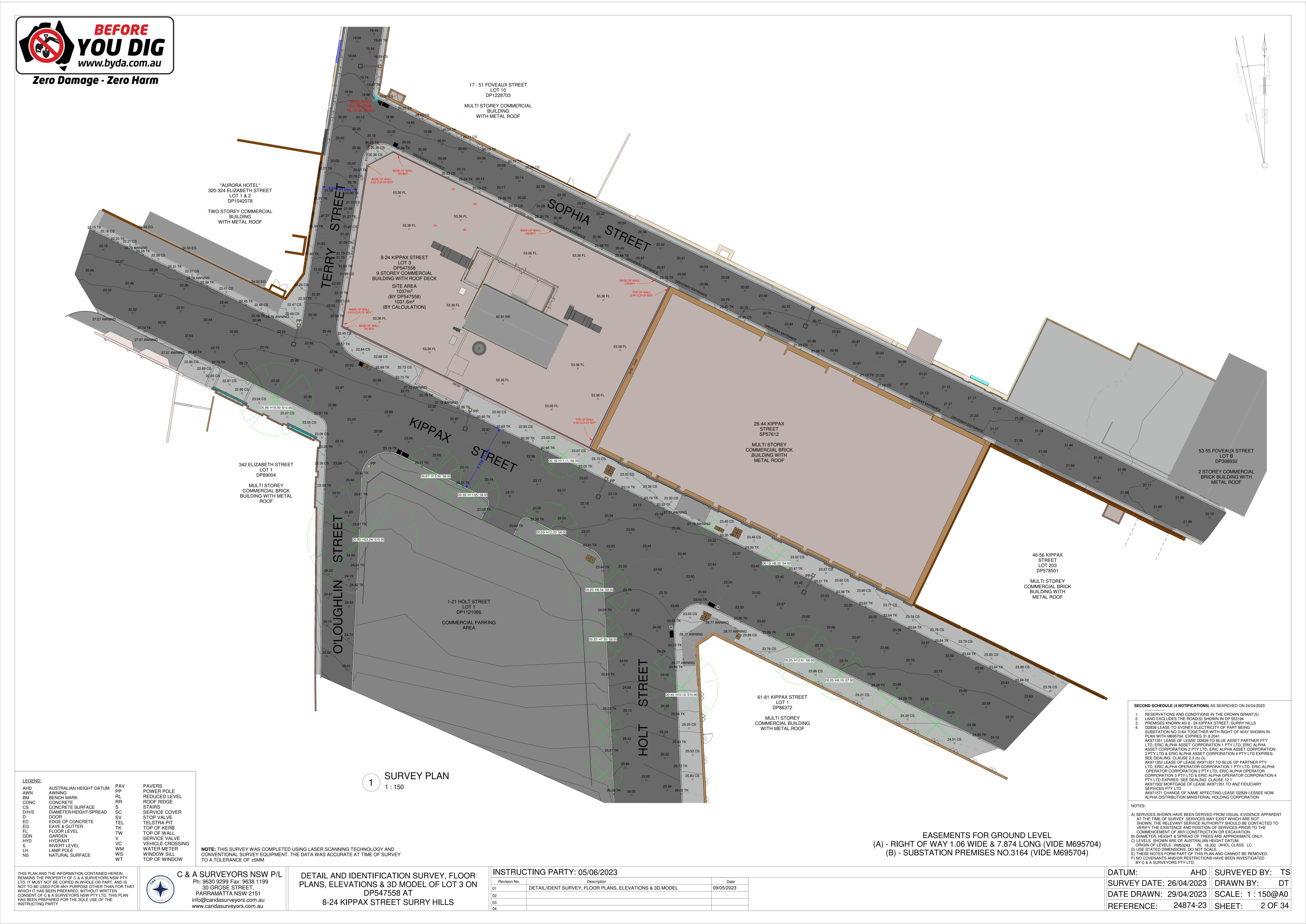
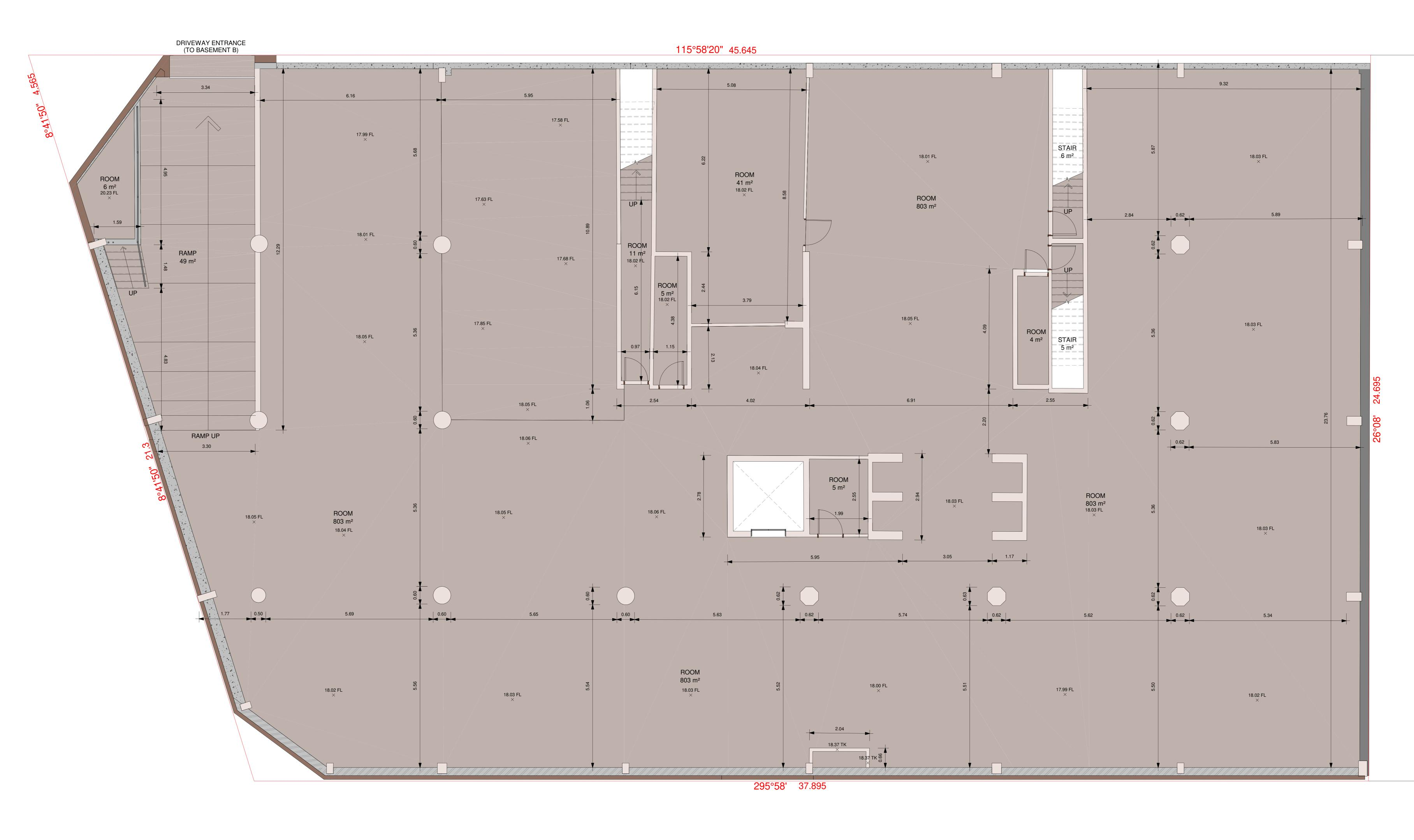
PROJECT NAME:	DETAIL/IDENT SURVEY, FLOOR PLANS, ELEVATIONS & 3D MODEL	REVISION:	1
CLIENT NAME:	05/06/2023	MODELER:	JM/DT
PROJECT NO.	24874-23	CHECKED BY:	MR
PROJECT ADDRESS:	8-24 KIPPAX STREET SURRY HILLS	ISSUE DATE:	05/06/2023







BASEMENT B AREA		
LEVEL	NAME	AREA
BASEMENT B	RAMP	49 m²
BASEMENT B	ROOM	803 m <sup>2</sup>
BASEMENT B	ROOM	6 m <sup>2</sup>
BASEMENT B	ROOM	41 m <sup>2</sup>
BASEMENT B	ROOM	5 m <sup>2</sup>
BASEMENT B	ROOM	11 m <sup>2</sup>
BASEMENT B	ROOM	5 m <sup>2</sup>
BASEMENT B	ROOM	4 m <sup>2</sup>
BASEMENT B	STAIR	6 m <sup>2</sup>
BASEMENT B	STAIR	5 m <sup>2</sup>

	•	<b>O</b> 17 till t		•	
ASEMENT E	3	STAIR		5 m²	
LEGEND: AHD AWN BM CONC		ALIAN HEIGHT DATUM G MARK	PAV PP RL RR	/ PAVERS	POLE ED LEVEL
CS D/H/S D EC EG FL	CONCR DIAMET DOOR EDGE C	ETE SURFACE ER/HEIGHT/SPREAD OF CONCRETE GUTTER	S SC SV TEL TK TW	STAIRS SERVIC STOP V	E COVER ALVE A PIT KERB
GDN HYD IL LH NS	GARDE HYDRA INVERT LAMP P NATUR	NT LEVEL	V VC WM WS	SERVIC VEHICLI	E VALVE E CROSSINO METER

THIS PLAN AND THE INFORMATION CONTAINED HEREIN REMAINS THE PROPERTY OF C & A SURVEYORS NSW PTY

WHICH IT HAS BEEN PREPARED, WITHOUT WRITTEN

HAS BEEN PREPARED FOR THE SOLE USE OF THE

INSTRUCTING PARTY

LTD. IT MUST NOT BE COPIED IN WHOLE OR PART, AND IS NOT TO BE USED FOR ANY PURPOSE OTHER THAN FOR THAT

CONSENT OF C & A SURVEYORS NSW PTY LTD. THIS PLAN

**NOTE:** THIS SURVEY WAS COMPLETED USING LASER SCANNING TECHNOLOGY AND CONVENTIONAL SURVEY EQUIPMENT. THE DATA WAS ACCURATE AT TIME OF SURVEY TO A TOLERANCE OF ±5MM

C & A SURVEYORS NSW P/L
Ph: 9630 9299 Fax: 9638 1199
30 GROSE STREET,
PARRAMATTA NSW 2151
info@candasurveyors.com.au
www.candasurveyors.com.au

TOP OF WINDOW

DETAIL AND IDENTIFICATION SURVEY, FLOOR PLANS, ELEVATIONS & 3D MODEL OF LOT 3 ON DP547558 AT 8-24 KIPPAX STREET SURRY HILLS

INSTRUC		
Revision No.	Description	Date
01	DETAIL/IDENT SURVEY, FLOOR PLANS, ELEVATIONS & 3D MODEL	09/05/2023
02		
03		
04		

BASEMENT B FLOOR PLAN

SECOND SCHEDULE (4 NOTIFICATIONS) AS SEARCHED ON 24/04/2023 1. RESERVATIONS AND CONDITIONS IN THE CROWN GRANT(S) 2. LAND EXCLUDES THE ROAD(S) SHOWN IN DP 553194 3. PREMISES KNOWN AS 8 - 24 KIPPAX STREET, SURRY HILLS 4. I32839 LEASE TO SYDNEY ELECTRICITY OF PART BEING SUBSTATION NO.3164 TOGETHER WITH RIGHT OF WAY SHOWN IN PLAN WITH M695704. EXPIRES 31.8.2041 AK971351 LEASE OF LEASE I32839 TO BLUE ASSET PARTNER PTY LTD, ERIC ALPHA ASSET CORPORATION 1 PTY LTD, ERIC ALPHA ASSET CORPORATION 2 PTY LTD, ERIC ALPHA ASSET CORPORATION 3 PTY LTD & ERIC ALPHA ASSET CORPORATION 4 PTY LTD EXPIRES: SEE DEALING. CLAUSE 2.3 (b) (ii). AK971352 LEASE OF LEASE AK971351 TO BLUE OP PARTNER PTY LTD, ERIC ALPHA OPERATOR CORPORATION 1 PTY LTD, ERIC ALPHA OPERATOR CORPORATION 2 PTY LTD, ERIC ALPHA OPERATOR CORPORATION 3 PTY LTD & ERIC ALPHA OPERATOR CORPORATION 4 PTY LTD EXPIRES: SEE DEALING. CLAUSE 12.1 AK971502 MORTGAGE OF LEASE AK971351 TO ANZ FIDUCIARY SERVICES PTY LTD

SERVICES PTY LTD

AK971571 CHANGE OF NAME AFFECTING LEASE I32839 LESSEE NOW

ALPHA DISTRIBUTION MINISTERIAL HOLDING CORPORATION

NOTES:

A) SERVICES SHOWN HAVE BEEN DERIVED FROM VISUAL EVIDENCE APPARENT AT THE TIME OF SURVEY. SERVICES MAY EXIST WHICH ARE NOT SHOWN. THE RELEVANT SERVICE AUTHORITY SHOULD BE CONTACTED TO VERIFY THE EXISTENCE AND POSITION OF SERVICES PRIOR TO THE COMMENCEMENT OF ANY CONSTRUCTION OR EXCAVATION.

B) DIAMETER, HEIGHT & SPREAD OF TREES ARE APPROXIMATE ONLY.

C) LEVELS SHOWN ARE OF AUSTRALIAN HEIGHT DATUM.

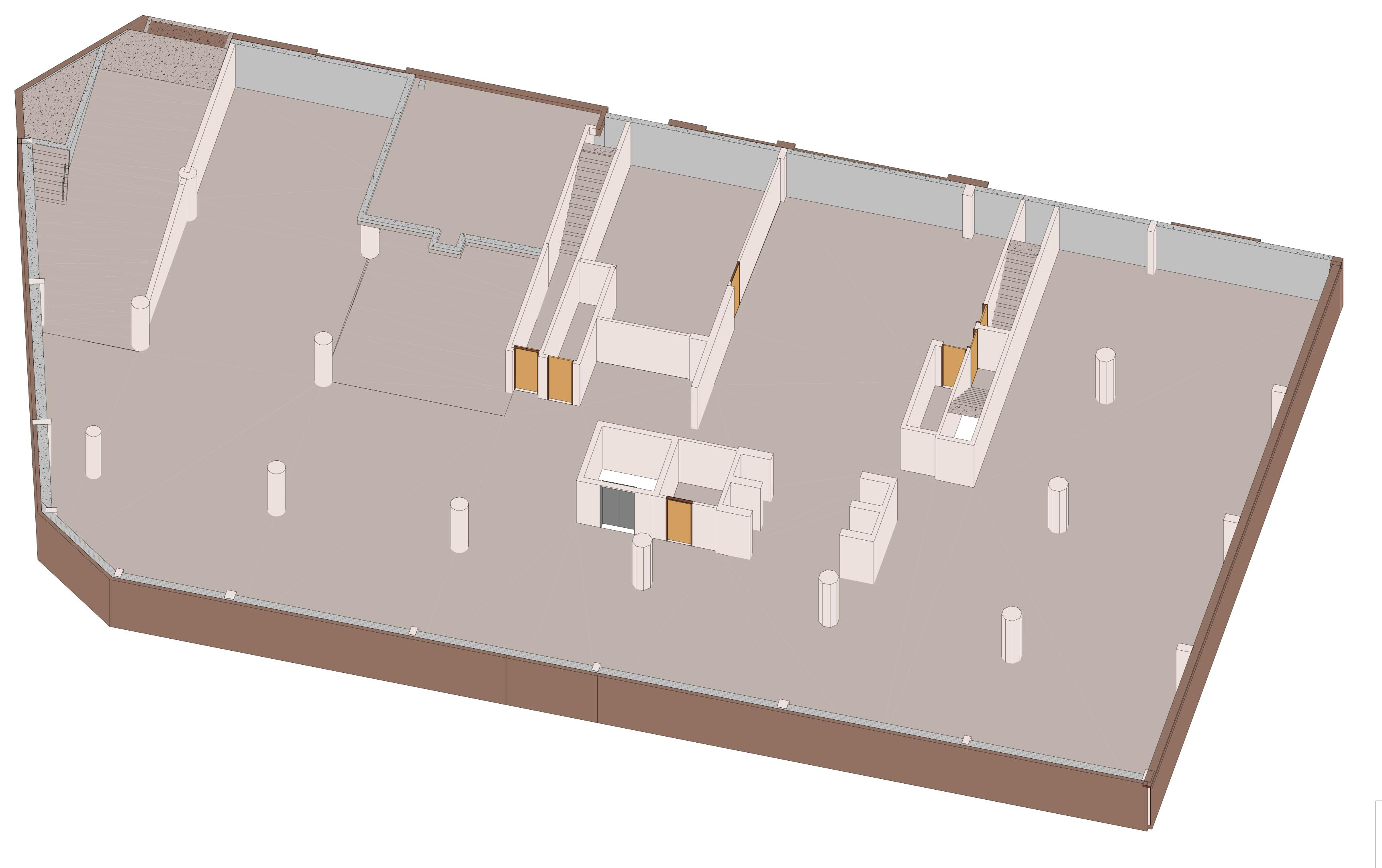
ORIGIN OF LEVELS: PM53243 RL 18.302 (AHD), CLASS LC

D) USE STATED DIMENSIONS. DO NOT SCALE.

E) THESE NOTES FORM PART OF THIS PLAN AND CANNOT BE REMOVED.

F) NO COVENANTS AND/OR RESTRICTIONS HAVE BEEN INVESTIGATED BY C & A SURVEYORS PTY LTD.

DATUM: AHD SURVEYED BY: TS
SURVEY DATE: 26/04/2023 DRAWN BY: DT
DATE DRAWN: 29/04/2023 SCALE: 1:50@A0
REFERENCE: 24874-23 SHEET: 3 OF 34



BASEMENT B 3D FLOOR PLAN VIEW

**PAVERS** AHD AWN BM AUSTRALIAN HEIGHT DATUM POWER POLE AWNING REDUCED LEVEL BENCH MARK ROOF RIDGE CONC CONCRETE STAIRS CONCRETE SURFACE D/H/S DIAMETER/HEIGHT/SPREAD SC SERVICE COVER DOOR STOP VALVE EDGE OF CONCRETE TEL TELSTRA PIT **EAVE & GUTTER** TOP OF KERB TK FLOOR LEVEL TOP OF WALL GDN HYD GARDEN SERVICE VALVE HYDRANT VEHICLE CROSSING INVERT LEVEL WM WATER METER

WS WT

NOTE: THIS SURVEY WAS COMPLETED USING LASER SCANNING TECHNOLOGY AND CONVENTIONAL SURVEY EQUIPMENT. THE DATA WAS ACCURATE AT TIME OF SURVEY TO A TOLERANCE OF ±5MM

THIS PLAN AND THE INFORMATION CONTAINED HEREIN REMAINS THE PROPERTY OF C & A SURVEYORS NSW PTY LTD. IT MUST NOT BE COPIED IN WHOLE OR PART, AND IS NOT TO BE USED FOR ANY PURPOSE OTHER THAN FOR THAT WHICH IT HAS BEEN PREPARED, WITHOUT WRITTEN CONSENT OF C & A SURVEYORS NSW PTY LTD. THIS PLAN HAS BEEN PREPARED FOR THE SOLE USE OF THE INSTRUCTING PARTY

LAMP POLE

NATURAL SURFACE

C & A SURVEYORS NSW P/L Ph: 9630 9299 Fax: 9638 1199 30 GROSE STREET, PARRAMATTA NSW 2151 info@candasurveyors.com.au www.candasurveyors.com.au

WINDOW SILL

TOP OF WINDOW

DETAIL AND IDENTIFICATION SURVEY, FLOOR PLANS, ELEVATIONS & 3D MODEL OF LOT 3 ON DP547558 AT 8-24 KIPPAX STREET SURRY HILLS

INSTRUC	CTING PARTY: 05/06/2023
Revision No.	Description
01	DETAIL/IDENT SURVEY, FLOOR PLANS, ELEVATIONS & 3D MODEL
02	
03	

Date

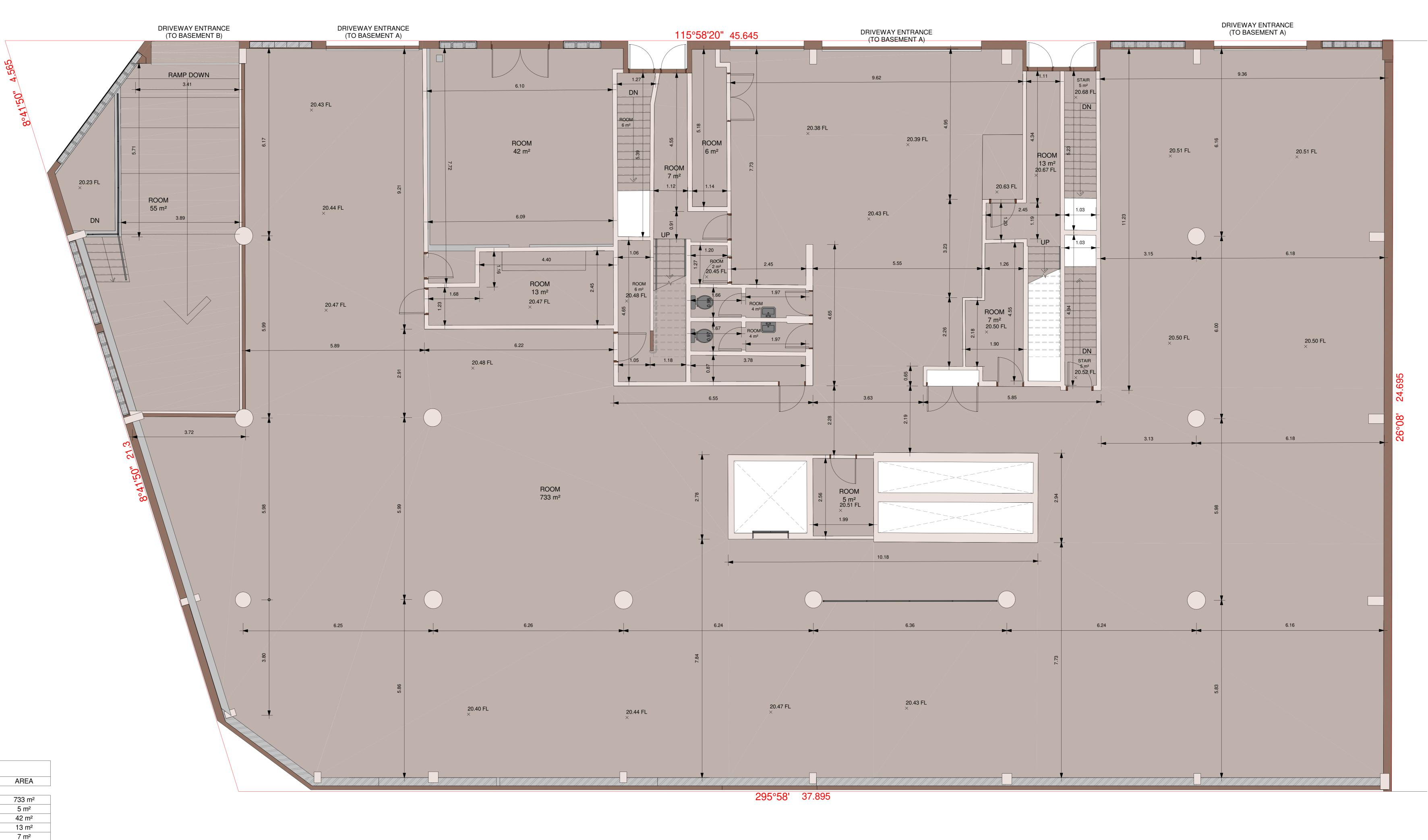
09/05/2023

SECOND SCHEDULE (4 NOTIFICATIONS) AS SEARCHED ON 24/04/2023 1. RESERVATIONS AND CONDITIONS IN THE CROWN GRANT(S) 2. LAND EXCLUDES THE ROAD(S) SHOWN IN DP 553194 3. PREMISES KNOWN AS 8 - 24 KIPPAX STREET, SURRY HILLS 4. I32839 LEASE TO SYDNEY ELECTRICITY OF PART BEING SUBSTATION NO.3164 TOGETHER WITH RIGHT OF WAY SHOWN IN PLAN WITH M695704. EXPIRES 31.8.2041 AK971351 LEASE OF LEASE I32839 TO BLUE ASSET PARTNER PTY LTD, ERIC ALPHA ASSET CORPORATION 1 PTY LTD, ERIC ALPHA ASSET CORPORATION 2 PTY LTD, ERIC ALPHA ASSET CORPORATION 3 PTY LTD & ERIC ALPHA ASSET CORPORATION 4 PTY LTD EXPIRES: SEE DEALING. CLAUSE 2.3 (b) (ii). AK971352 LEASE OF LEASE AK971351 TO BLUE OP PARTNER PTY LTD, ERIC ALPHA OPERATOR CORPORATION 1 PTY LTD, ERIC ALPHA OPERATOR CORPORATION 2 PTY LTD, ERIC ALPHA OPERATOR CORPORATION 3 PTY LTD & ERIC ALPHA OPERATOR CORPORATION 4 PTY LTD EXPIRES: SEE DEALING. CLAUSE 12.1 AK971502 MORTGAGE OF LEASE AK971351 TO ANZ FIDUCIARY SERVICES PTY LTD AK971571 CHANGE OF NAME AFFECTING LEASE I32839 LESSEE NOW

ALPHA DISTRIBUTION MINISTERIAL HOLDING CORPORATION A) SERVICES SHOWN HAVE BEEN DERIVED FROM VISUAL EVIDENCE APPARENT

AT THE TIME OF SURVEY. SERVICES MAY EXIST WHICH ARE NOT SHOWN. THE RELEVANT SERVICE AUTHORITY SHOULD BE CONTACTED TO VERIFY THE EXISTENCE AND POSITION OF SERVICES PRIOR TO THE COMMENCEMENT OF ANY CONSTRUCTION OR EXCAVATION. B) DIAMETER, HEIGHT & SPREAD OF TREES ARE APPROXIMATE ONLY. C) LEVELS SHOWN ARE OF AUSTRALIAN HEIGHT DATUM. ORIGIN OF LEVELS: PM53243 RL 18.302 (AHD), CLASS LC D) USE STATED DIMENSIONS. DO NOT SCALE. E) THESE NOTES FORM PART OF THIS PLAN AND CANNOT BE REMOVED. F) NO COVENANTS AND/OR RESTRICTIONS HAVE BEEN INVESTIGATED

BY C & A SURVEYORS PTY LTD. AHD | SURVEYED BY: TS DATUM: SURVEY DATE: 26/04/2023 DRAWN BY: DATE DRAWN: 29/04/2023 | SCALE: @A0



ROOM ROOM BASEMENT A ROOM 6 m² BASEMENT A **ROOM**  $6 \text{ m}^2$ BASEMENT A **ROOM** 6 m<sup>2</sup> BASEMENT A **ROOM** 2 m<sup>2</sup> BASEMENT A **ROOM**  $4 \text{ m}^2$ BASEMENT A ROOM  $4 \text{ m}^2$ BASEMENT A ROOM 7 m<sup>2</sup> **BASEMENT A** ROOM 13 m<sup>2</sup> BASEMENT A ROOM 55 m<sup>2</sup> BASEMENT A STAIR  $5 \text{ m}^2$ BASEMENT A  $5 \text{ m}^2$ 

BASEMENT A AREA

LEGEND: AHD AWN **AWNING** BENCH MARK CONC CONCRETE

D/H/S

HYD

**PAVERS** AUSTRALIAN HEIGHT DATUM POWER POLE REDUCED LEVEL ROOF RIDGE STAIRS CONCRETE SURFACE DIAMETER/HEIGHT/SPREAD SC SERVICE COVER DOOR STOP VALVE EDGE OF CONCRETE TEL TELSTRA PIT EAVE & GUTTER TOP OF KERB TK FLOOR LEVEL TOP OF WALL GARDEN SERVICE VALVE HYDRANT VEHICLE CROSSING INVERT LEVEL WM WATER METER LAMP POLE WS WT WINDOW SILL

BASEMENT A FLOOR PLAN

THIS PLAN AND THE INFORMATION CONTAINED HEREIN REMAINS THE PROPERTY OF C & A SURVEYORS NSW PTY LTD. IT MUST NOT BE COPIED IN WHOLE OR PART, AND IS NOT TO BE USED FOR ANY PURPOSE OTHER THAN FOR THAT WHICH IT HAS BEEN PREPARED, WITHOUT WRITTEN CONSENT OF C & A SURVEYORS NSW PTY LTD. THIS PLAN HAS BEEN PREPARED FOR THE SOLE USE OF THE INSTRUCTING PARTY

NATURAL SURFACE

www.candasurveyors.com.au

TO A TOLERANCE OF ±5MM

TOP OF WINDOW

C & A SURVEYORS NSW P/L DETAIL AND IDENTIFICATION SURVEY, FLOOR Ph: 9630 9299 Fax: 9638 1199 PLANS, ELEVATIONS & 3D MODEL OF LOT 3 ON 30 GROSE STREET, DP547558 AT PARRAMATTA NSW 2151 info@candasurveyors.com.au 8-24 KIPPAX STREET SURRY HILLS

NOTE: THIS SURVEY WAS COMPLETED USING LASER SCANNING TECHNOLOGY AND

CONVENTIONAL SURVEY EQUIPMENT. THE DATA WAS ACCURATE AT TIME OF SURVEY

INSTRUCTING PARTY: 05/06/2023 Revision No. DETAIL/IDENT SURVEY, FLOOR PLANS, ELEVATIONS & 3D MODEL

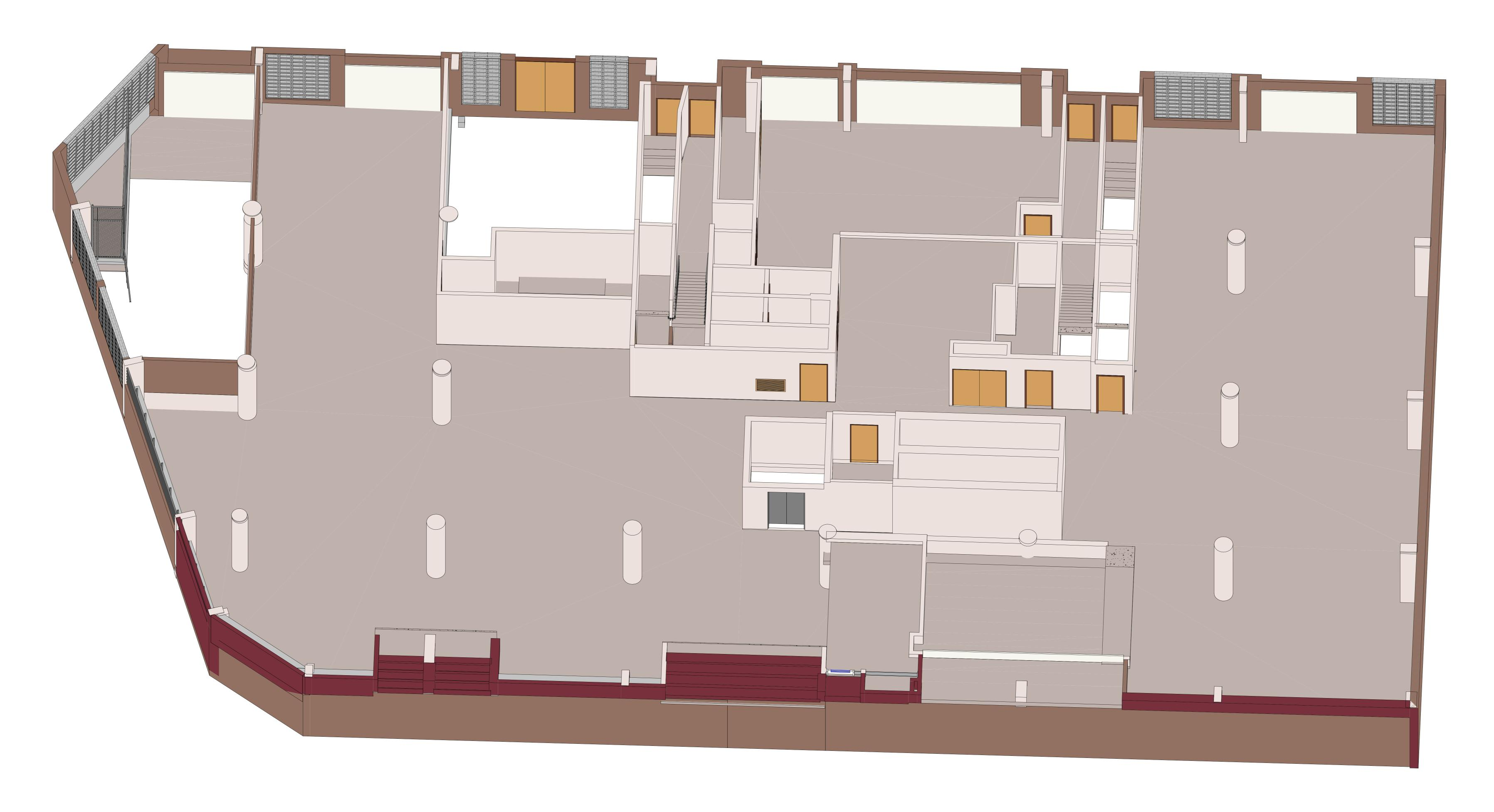
Date 09/05/2023 SECOND SCHEDULE (4 NOTIFICATIONS) AS SEARCHED ON 24/04/2023 1. RESERVATIONS AND CONDITIONS IN THE CROWN GRANT(S) 2. LAND EXCLUDES THE ROAD(S) SHOWN IN DP 553194 3. PREMISES KNOWN AS 8 - 24 KIPPAX STREET, SURRY HILLS 4. I32839 LEASE TO SYDNEY ELECTRICITY OF PART BEING SUBSTATION NO.3164 TOGETHER WITH RIGHT OF WAY SHOWN IN PLAN WITH M695704. EXPIRES 31.8.2041 AK971351 LEASE OF LEASE I32839 TO BLUE ASSET PARTNER PTY LTD, ERIC ALPHA ASSET CORPORATION 1 PTY LTD, ERIC ALPHA ASSET CORPORATION 2 PTY LTD, ERIC ALPHA ASSET CORPORATION 3 PTY LTD & ERIC ALPHA ASSET CORPORATION 4 PTY LTD EXPIRES: SEE DEALING. CLAUSE 2.3 (b) (ii). AK971352 LEASE OF LEASE AK971351 TO BLUE OP PARTNER PTY LTD, ERIC ALPHA OPERATOR CORPORATION 1 PTY LTD, ERIC ALPHA OPERATOR CORPORATION 2 PTY LTD, ERIC ALPHA OPERATOR CORPORATION 3 PTY LTD & ERIC ALPHA OPERATOR CORPORATION 4 PTY LTD EXPIRES: SEE DEALING. CLAUSE 12.1 AK971502 MORTGAGE OF LEASE AK971351 TO ANZ FIDUCIARY SERVICES PTY LTD

AK971571 CHANGE OF NAME AFFECTING LEASE I32839 LESSEE NOW ALPHA DISTRIBUTION MINISTERIAL HOLDING CORPORATION

A) SERVICES SHOWN HAVE BEEN DERIVED FROM VISUAL EVIDENCE APPARENT AT THE TIME OF SURVEY. SERVICES MAY EXIST WHICH ARE NOT SHOWN. THE RELEVANT SERVICE AUTHORITY SHOULD BE CONTACTED TO VERIFY THE EXISTENCE AND POSITION OF SERVICES PRIOR TO THE COMMENCEMENT OF ANY CONSTRUCTION OR EXCAVATION. B) DIAMETER, HEIGHT & SPREAD OF TREES ARE APPROXIMATE ONLY. C) LEVELS SHOWN ARE OF AUSTRALIAN HEIGHT DATUM. ORIGIN OF LEVELS: PM53243 RL 18.302 (AHD), CLASS LC D) USE STATED DIMENSIONS. DO NOT SCALE. E) THESE NOTES FORM PART OF THIS PLAN AND CANNOT BE REMOVED.

BY C & A SURVEYORS PTY LTD. AHD SURVEYED BY: TS DATUM: SURVEY DATE: 26/04/2023 DRAWN BY: DATE DRAWN: 29/04/2023 | SCALE: 1:50@A0 24874-23 | SHEET:

F) NO COVENANTS AND/OR RESTRICTIONS HAVE BEEN INVESTIGATED



BASEMENT A 3D FLOOR PLAN VIEW

AUSTRALIAN HEIGHT DATUM PAV **PAVERS** AHD AWN BM POWER POLE AWNING REDUCED LEVEL BENCH MARK ROOF RIDGE CONC CONCRETE STAIRS CONCRETE SURFACE D/H/S DIAMETER/HEIGHT/SPREAD SC SERVICE COVER DOOR STOP VALVE EDGE OF CONCRETE TEL TELSTRA PIT **EAVE & GUTTER** TOP OF KERB TK FLOOR LEVEL TOP OF WALL GARDEN SERVICE VALVE HYD HYDRANT VEHICLE CROSSING INVERT LEVEL WM WATER METER LAMP POLE WS WT WINDOW SILL NATURAL SURFACE

NOTE: THIS SURVEY WAS COMPLETED USING LASER SCANNING TECHNOLOGY AND CONVENTIONAL SURVEY EQUIPMENT. THE DATA WAS ACCURATE AT TIME OF SURVEY TO A TOLERANCE OF ±5MM

THIS PLAN AND THE INFORMATION CONTAINED HEREIN REMAINS THE PROPERTY OF C & A SURVEYORS NSW PTY LTD. IT MUST NOT BE COPIED IN WHOLE OR PART, AND IS NOT TO BE USED FOR ANY PURPOSE OTHER THAN FOR THAT WHICH IT HAS BEEN PREPARED, WITHOUT WRITTEN CONSENT OF C & A SURVEYORS NSW PTY LTD. THIS PLAN HAS BEEN PREPARED FOR THE SOLE USE OF THE INSTRUCTING PARTY

C & A SURVEYORS NSW P/L Ph: 9630 9299 Fax: 9638 1199 30 GROSE STREET, PARRAMATTA NSW 2151 info@candasurveyors.com.au www.candasurveyors.com.au

TOP OF WINDOW

DETAIL AND IDENTIFICATION SURVEY, FLOOR PLANS, ELEVATIONS & 3D MODEL OF LOT 3 ON DP547558 AT 8-24 KIPPAX STREET SURRY HILLS

NSTRUCTING PARTY: 05/06/2023			
Revision No.	Description	Date	
)1	DETAIL/IDENT SURVEY, FLOOR PLANS, ELEVATIONS & 3D MODEL	09/05/2023	
)2			
)3			

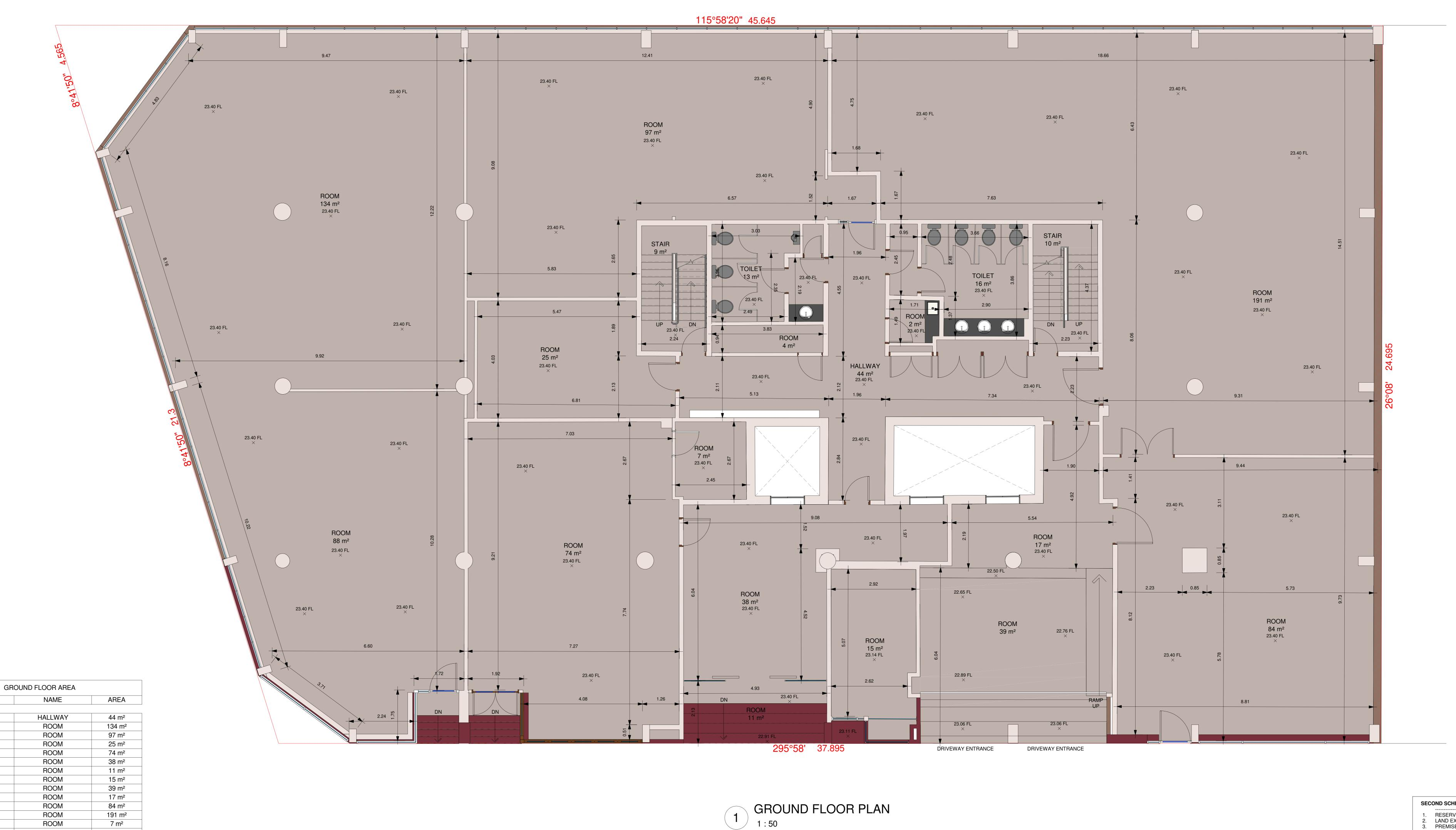
SECOND SCHEDULE (4 NOTIFICATIONS) AS SEARCHED ON 24/04/2023 1. RESERVATIONS AND CONDITIONS IN THE CROWN GRANT(S) 2. LAND EXCLUDES THE ROAD(S) SHOWN IN DP 553194

3. PREMISES KNOWN AS 8 - 24 KIPPAX STREET, SURRY HILLS 4. I32839 LEASE TO SYDNEY ELECTRICITY OF PART BEING SUBSTATION NO.3164 TOGETHER WITH RIGHT OF WAY SHOWN IN PLAN WITH M695704. EXPIRES 31.8.2041 AK971351 LEASE OF LEASE I32839 TO BLUE ASSET PARTNER PTY LTD, ERIC ALPHA ASSET CORPORATION 1 PTY LTD, ERIC ALPHA ASSET CORPORATION 2 PTY LTD, ERIC ALPHA ASSET CORPORATION 3 PTY LTD & ERIC ALPHA ASSET CORPORATION 4 PTY LTD EXPIRES: SEE DEALING. CLAUSE 2.3 (b) (ii). AK971352 LEASE OF LEASE AK971351 TO BLUE OP PARTNER PTY LTD, ERIC ALPHA OPERATOR CORPORATION 1 PTY LTD, ERIC ALPHA OPERATOR CORPORATION 2 PTY LTD, ERIC ALPHA OPERATOR CORPORATION 3 PTY LTD & ERIC ALPHA OPERATOR CORPORATION 4 PTY LTD EXPIRES: SEE DEALING. CLAUSE 12.1 AK971502 MORTGAGE OF LEASE AK971351 TO ANZ FIDUCIARY

SERVICES PTY LTD AK971571 CHANGE OF NAME AFFECTING LEASE I32839 LESSEE NOW ALPHA DISTRIBUTION MINISTERIAL HOLDING CORPORATION

A) SERVICES SHOWN HAVE BEEN DERIVED FROM VISUAL EVIDENCE APPARENT AT THE TIME OF SURVEY. SERVICES MAY EXIST WHICH ARE NOT SHOWN. THE RELEVANT SERVICE AUTHORITY SHOULD BE CONTACTED TO VERIFY THE EXISTENCE AND POSITION OF SERVICES PRIOR TO THE COMMENCEMENT OF ANY CONSTRUCTION OR EXCAVATION. B) DIAMETER, HEIGHT & SPREAD OF TREES ARE APPROXIMATE ONLY. C) LEVELS SHOWN ARE OF AUSTRALIAN HEIGHT DATUM. ORIGIN OF LEVELS: PM53243 RL 18.302 (AHD), CLASS LC D) USE STATED DIMENSIONS. DO NOT SCALE. E) THESE NOTES FORM PART OF THIS PLAN AND CANNOT BE REMOVED. F) NO COVENANTS AND/OR RESTRICTIONS HAVE BEEN INVESTIGATED

BY C & A SURVEYORS PTY LTD. AHD SURVEYED BY: TS DATUM: SURVEY DATE: 26/04/2023 DRAWN BY: DATE DRAWN: 29/04/2023 | SCALE: @A0 24874-23 | SHEET:



LEGEND: AUSTRALIAN HEIGHT DATUM PAV **PAVERS** AHD AWN **POWER POLE** AWNING REDUCED LEVEL BENCH MARK ROOF RIDGE CONC CONCRETE STAIRS CONCRETE SURFACE D/H/S DIAMETER/HEIGHT/SPREAD SC SERVICE COVER

ROOM

**ROOM** 

**ROOM** 

ROOM

ROOM

**STAIR** 

**TOILET** 

TOILET

191 m²

 $7 \text{ m}^2$ 

 $2 \text{ m}^2$ 

 $4 \text{ m}^2$ 

88 m²

9 m²

10 m<sup>2</sup>

16 m<sup>2</sup>

13 m<sup>2</sup>

TOP OF WINDOW

DOOR STOP VALVE EDGE OF CONCRETE TEL TELSTRA PIT EAVE & GUTTER TOP OF KERB TK FLOOR LEVEL TOP OF WALL GARDEN SERVICE VALVE HYD HYDRANT VEHICLE CROSSING INVERT LEVEL WM WATER METER LAMP POLE WS WT WINDOW SILL

NATURAL SURFACE

LEVEL

GROUND FLOOR GROUND FLOOR

GROUND FLOOR

GROUND FLOOR

GROUND FLOOR

GROUND FLOOR

GROUND FLOOR

GROUND FLOOR GROUND FLOOR

GROUND FLOOR

GROUND FLOOR

GROUND FLOOR

GROUND FLOOR

GROUND FLOOR

GROUND FLOOR

GROUND FLOOR

GROUND FLOOR

GROUND FLOOR

GROUND FLOOR

GROUND FLOOR

INSTRUCTING PARTY

NOTE: THIS SURVEY WAS COMPLETED USING LASER SCANNING TECHNOLOGY AND CONVENTIONAL SURVEY EQUIPMENT. THE DATA WAS ACCURATE AT TIME OF SURVEY TO A TOLERANCE OF ±5MM

THIS PLAN AND THE INFORMATION CONTAINED HEREIN REMAINS THE PROPERTY OF C & A SURVEYORS NSW PTY LTD. IT MUST NOT BE COPIED IN WHOLE OR PART, AND IS NOT TO BE USED FOR ANY PURPOSE OTHER THAN FOR THAT WHICH IT HAS BEEN PREPARED, WITHOUT WRITTEN CONSENT OF C & A SURVEYORS NSW PTY LTD. THIS PLAN HAS BEEN PREPARED FOR THE SOLE USE OF THE

C & A SURVEYORS NSW P/L DETAIL AND IDENTIFICATION SURVEY, FLOOR Ph: 9630 9299 Fax: 9638 1199 PLANS, ELEVATIONS & 3D MODEL OF LOT 3 ON 30 GROSE STREET, DP547558 AT PARRAMATTA NSW 2151 info@candasurveyors.com.au 8-24 KIPPAX STREET SURRY HILLS www.candasurveyors.com.au

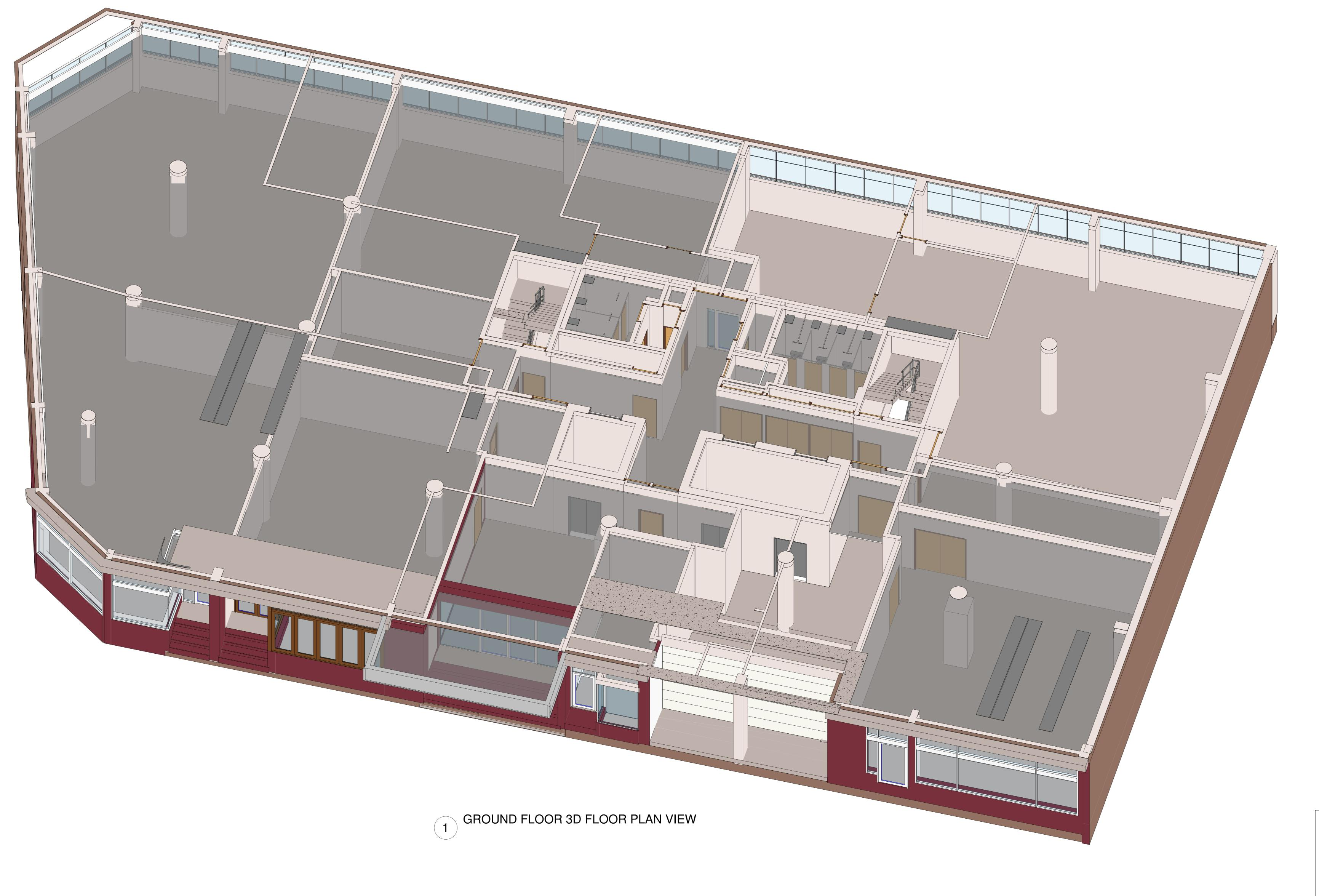
INSTRUCTING PARTY: 05/06/2023 Revision No. Date DETAIL/IDENT SURVEY, FLOOR PLANS, ELEVATIONS & 3D MODEL 09/05/2023 SECOND SCHEDULE (4 NOTIFICATIONS) AS SEARCHED ON 24/04/2023 1. RESERVATIONS AND CONDITIONS IN THE CROWN GRANT(S) 2. LAND EXCLUDES THE ROAD(S) SHOWN IN DP 553194 3. PREMISES KNOWN AS 8 - 24 KIPPAX STREET, SURRY HILLS 4. I32839 LEASE TO SYDNEY ELECTRICITY OF PART BEING SUBSTATION NO.3164 TOGETHER WITH RIGHT OF WAY SHOWN IN PLAN WITH M695704. EXPIRES 31.8.2041 AK971351 LEASE OF LEASE I32839 TO BLUE ASSET PARTNER PTY LTD, ERIC ALPHA ASSET CORPORATION 1 PTY LTD, ERIC ALPHA ASSET CORPORATION 2 PTY LTD, ERIC ALPHA ASSET CORPORATION 3 PTY LTD & ERIC ALPHA ASSET CORPORATION 4 PTY LTD EXPIRES: SEE DEALING. CLAUSE 2.3 (b) (ii). AK971352 LEASE OF LEASE AK971351 TO BLUE OP PARTNER PTY LTD, ERIC ALPHA OPERATOR CORPORATION 1 PTY LTD, ERIC ALPHA OPERATOR CORPORATION 2 PTY LTD, ERIC ALPHA OPERATOR CORPORATION 3 PTY LTD & ERIC ALPHA OPERATOR CORPORATION 4 PTY LTD EXPIRES: SEE DEALING. CLAUSE 12.1

AK971502 MORTGAGE OF LEASE AK971351 TO ANZ FIDUCIARY SERVICES PTY LTD AK971571 CHANGE OF NAME AFFECTING LEASE I32839 LESSEE NOW ALPHA DISTRIBUTION MINISTERIAL HOLDING CORPORATION

BY C & A SURVEYORS PTY LTD.

A) SERVICES SHOWN HAVE BEEN DERIVED FROM VISUAL EVIDENCE APPARENT AT THE TIME OF SURVEY. SERVICES MAY EXIST WHICH ARE NOT SHOWN. THE RELEVANT SERVICE AUTHORITY SHOULD BE CONTACTED TO VERIFY THE EXISTENCE AND POSITION OF SERVICES PRIOR TO THE COMMENCEMENT OF ANY CONSTRUCTION OR EXCAVATION. B) DIAMETER, HEIGHT & SPREAD OF TREES ARE APPROXIMATE ONLY. C) LEVELS SHOWN ARE OF AUSTRALIAN HEIGHT DATUM. ORIGIN OF LEVELS: PM53243 RL 18.302 (AHD), CLASS LC D) USE STATED DIMENSIONS. DO NOT SCALE. E) THESE NOTES FORM PART OF THIS PLAN AND CANNOT BE REMOVED. F) NO COVENANTS AND/OR RESTRICTIONS HAVE BEEN INVESTIGATED

AHD SURVEYED BY: TS DATUM: SURVEY DATE: 26/04/2023 DRAWN BY: DATE DRAWN: 29/04/2023 | SCALE: 1:50@A0 24874-23 | SHEET:



AHD AWN BM CONC D/H/S DOOR GDN HYD

AUSTRALIAN HEIGHT DATUM PAV AWNING **BENCH MARK** CONCRETE CONCRETE SURFACE DIAMETER/HEIGHT/SPREAD SC EDGE OF CONCRETE TEL **EAVE & GUTTER** TK FLOOR LEVEL GARDEN HYDRANT INVERT LEVEL WM LAMP POLE WS WT NATURAL SURFACE

SERVICE COVER STOP VALVE TELSTRA PIT TOP OF KERB TOP OF WALL SERVICE VALVE VEHICLE CROSSING WATER METER WINDOW SILL

**PAVERS** 

STAIRS

POWER POLE

ROOF RIDGE

REDUCED LEVEL

TOP OF WINDOW

NOTE: THIS SURVEY WAS COMPLETED USING LASER SCANNING TECHNOLOGY AND CONVENTIONAL SURVEY EQUIPMENT. THE DATA WAS ACCURATE AT TIME OF SURVEY TO A TOLERANCE OF ±5MM

THIS PLAN AND THE INFORMATION CONTAINED HEREIN REMAINS THE PROPERTY OF C & A SURVEYORS NSW PTY LTD. IT MUST NOT BE COPIED IN WHOLE OR PART, AND IS NOT TO BE USED FOR ANY PURPOSE OTHER THAN FOR THAT WHICH IT HAS BEEN PREPARED, WITHOUT WRITTEN CONSENT OF C & A SURVEYORS NSW PTY LTD. THIS PLAN HAS BEEN PREPARED FOR THE SOLE USE OF THE INSTRUCTING PARTY

C & A SURVEYORS NSW P/L Ph: 9630 9299 Fax: 9638 1199 30 GROSE STREET, PARRAMATTA NSW 2151 info@candasurveyors.com.au www.candasurveyors.com.au

DETAIL AND IDENTIFICATION SURVEY, FLOOR PLANS, ELEVATIONS & 3D MODEL OF LOT 3 ON DP547558 AT 8-24 KIPPAX STREET SURRY HILLS

INSTRUCTING PARTY: 05/06/2023 Revision No. Date DETAIL/IDENT SURVEY, FLOOR PLANS, ELEVATIONS & 3D MODEL 09/05/2023 SECOND SCHEDULE (4 NOTIFICATIONS) AS SEARCHED ON 24/04/2023 1. RESERVATIONS AND CONDITIONS IN THE CROWN GRANT(S) 2. LAND EXCLUDES THE ROAD(S) SHOWN IN DP 553194 3. PREMISES KNOWN AS 8 - 24 KIPPAX STREET, SURRY HILLS 4. I32839 LEASE TO SYDNEY ELECTRICITY OF PART BEING SUBSTATION NO.3164 TOGETHER WITH RIGHT OF WAY SHOWN IN PLAN WITH M695704. EXPIRES 31.8.2041 AK971351 LEASE OF LEASE I32839 TO BLUE ASSET PARTNER PTY LTD, ERIC ALPHA ASSET CORPORATION 1 PTY LTD, ERIC ALPHA ASSET CORPORATION 2 PTY LTD, ERIC ALPHA ASSET CORPORATION 3 PTY LTD & ERIC ALPHA ASSET CORPORATION 4 PTY LTD EXPIRES: SEE DEALING. CLAUSE 2.3 (b) (ii). AK971352 LEASE OF LEASE AK971351 TO BLUE OP PARTNER PTY LTD, ERIC ALPHA OPERATOR CORPORATION 1 PTY LTD, ERIC ALPHA

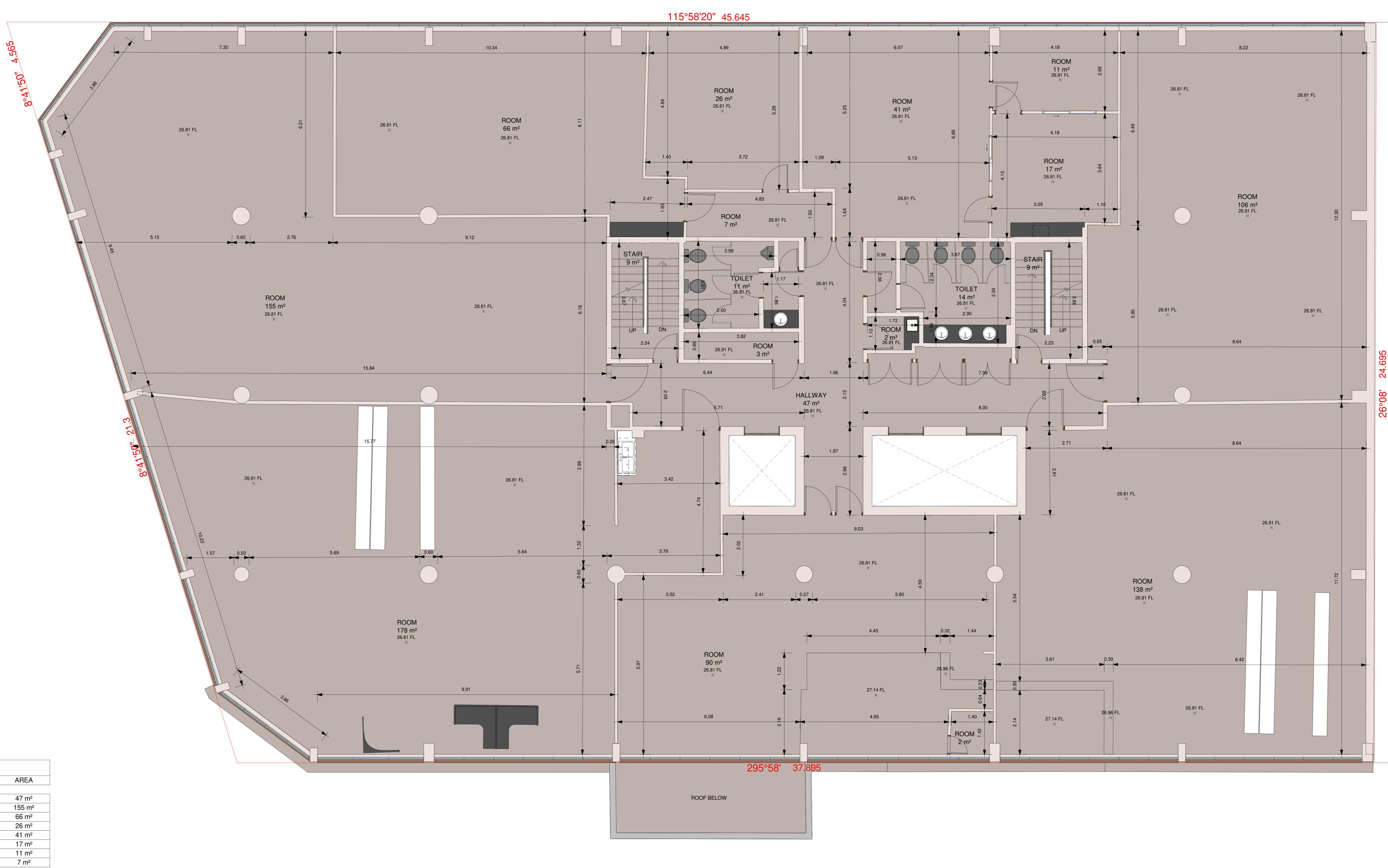
AK971502 MORTGAGE OF LEASE AK971351 TO ANZ FIDUCIARY SERVICES PTY LTD AK971571 CHANGE OF NAME AFFECTING LEASE I32839 LESSEE NOW ALPHA DISTRIBUTION MINISTERIAL HOLDING CORPORATION

PTY LTD EXPIRES: SEE DEALING. CLAUSE 12.1

OPERATOR CORPORATION 2 PTY LTD, ERIC ALPHA OPERATOR CORPORATION 3 PTY LTD & ERIC ALPHA OPERATOR CORPORATION 4

A) SERVICES SHOWN HAVE BEEN DERIVED FROM VISUAL EVIDENCE APPARENT AT THE TIME OF SURVEY. SERVICES MAY EXIST WHICH ARE NOT SHOWN. THE RELEVANT SERVICE AUTHORITY SHOULD BE CONTACTED TO VERIFY THE EXISTENCE AND POSITION OF SERVICES PRIOR TO THE COMMENCEMENT OF ANY CONSTRUCTION OR EXCAVATION. B) DIAMETER, HEIGHT & SPREAD OF TREES ARE APPROXIMATE ONLY. C) LEVELS SHOWN ARE OF AUSTRALIAN HEIGHT DATUM. ORIGIN OF LEVELS: PM53243 RL 18.302 (AHD), CLASS LC D) USE STATED DIMENSIONS. DO NOT SCALE. E) THESE NOTES FORM PART OF THIS PLAN AND CANNOT BE REMOVED. F) NO COVENANTS AND/OR RESTRICTIONS HAVE BEEN INVESTIGATED

BY C & A SURVEYORS PTY LTD. AHD SURVEYED BY: TS DATUM: ||SURVEY DATE: 26/04/2023 || DRAWN BY: DATE DRAWN: 29/04/2023 | SCALE: @A0 24874-23 | SHEET:



LEVEL 1 ROOM ROOM ROOM LEVEL 1 **ROOM** 178 m² LEVEL 1 ROOM 90 m<sup>2</sup> LEVEL 1 ROOM 138 m<sup>2</sup> LEVEL 1 **ROOM**  $3 \text{ m}^2$ LEVEL 1 **ROOM**  $2 \text{ m}^2$ LEVEL 1 **ROOM**  $2 \text{ m}^2$ 

LEVEL 1 AREA

LEVEL

LEVEL 1

LEVEL 1

LEVEL 1

LEVEL 1 **TOILET** 11 m<sup>2</sup> LEVEL 1 TOILET 14 m² AUSTRALIAN HEIGHT DATUM PAV **PAVERS** AWNING BENCH MARK

ROOM

**STAIR** 

LEGEND: AHD AWN BM CONC CONCRETE CONCRETE SURFACE D/H/S DIAMETER/HEIGHT/SPREAD SC DOOR EDGE OF CONCRETE TEL EAVE & GUTTER TK FLOOR LEVEL GARDEN HYD HYDRANT INVERT LEVEL LAMP POLE

NATURAL SURFACE

THIS PLAN AND THE INFORMATION CONTAINED HEREIN REMAINS THE PROPERTY OF C & A SURVEYORS NSW PTY

WHICH IT HAS BEEN PREPARED, WITHOUT WRITTEN

HAS BEEN PREPARED FOR THE SOLE USE OF THE

INSTRUCTING PARTY

LTD. IT MUST NOT BE COPIED IN WHOLE OR PART, AND IS NOT TO BE USED FOR ANY PURPOSE OTHER THAN FOR THAT

CONSENT OF C & A SURVEYORS NSW PTY LTD. THIS PLAN

**POWER POLE** REDUCED LEVEL ROOF RIDGE STAIRS SERVICE COVER STOP VALVE TELSTRA PIT TOP OF KERB TOP OF WALL SERVICE VALVE VEHICLE CROSSING WM WATER METER WS WT WINDOW SILL

TOP OF WINDOW

106 m<sup>2</sup>

9 m²

 $9 \text{ m}^2$ 

NOTE: THIS SURVEY WAS COMPLETED USING LASER SCANNING TECHNOLOGY AND CONVENTIONAL SURVEY EQUIPMENT. THE DATA WAS ACCURATE AT TIME OF SURVEY TO A TOLERANCE OF ±5MM

C & A SURVEYORS NSW P/L Ph: 9630 9299 Fax: 9638 1199 30 GROSE STREET, PARRAMATTA NSW 2151 info@candasurveyors.com.au

www.candasurveyors.com.au

DETAIL AND IDENTIFICATION SURVEY, FLOOR PLANS, ELEVATIONS & 3D MODEL OF LOT 3 ON DP547558 AT 8-24 KIPPAX STREET SURRY HILLS

INSTRUCTING PARTY: 05/06/2023			
Revision No.	Description	Date	
01	DETAIL/IDENT SURVEY, FLOOR PLANS, ELEVATIONS & 3D MODEL	09/05/2023	
02			
03			
0.4			

1 LEVEL 1 FLOOR PLAN
1:50

SECOND SCHEDULE (4 NOTIFICATIONS) AS SEARCHED ON 24/04/2023 1. RESERVATIONS AND CONDITIONS IN THE CROWN GRANT(S) 2. LAND EXCLUDES THE ROAD(S) SHOWN IN DP 553194 3. PREMISES KNOWN AS 8 - 24 KIPPAX STREET, SURRY HILLS 4. I32839 LEASE TO SYDNEY ELECTRICITY OF PART BEING SUBSTATION NO.3164 TOGETHER WITH RIGHT OF WAY SHOWN IN PLAN WITH M695704. EXPIRES 31.8.2041 AK971351 LEASE OF LEASE I32839 TO BLUE ASSET PARTNER PTY LTD, ERIC ALPHA ASSET CORPORATION 1 PTY LTD, ERIC ALPHA ASSET CORPORATION 2 PTY LTD, ERIC ALPHA ASSET CORPORATION 3 PTY LTD & ERIC ALPHA ASSET CORPORATION 4 PTY LTD EXPIRES: SEE DEALING. CLAUSE 2.3 (b) (ii). AK971352 LEASE OF LEASE AK971351 TO BLUE OP PARTNER PTY LTD, ERIC ALPHA OPERATOR CORPORATION 1 PTY LTD, ERIC ALPHA OPERATOR CORPORATION 2 PTY LTD, ERIC ALPHA OPERATOR

CORPORATION 3 PTY LTD & ERIC ALPHA OPERATOR CORPORATION 4

PTY LTD EXPIRES: SEE DEALING. CLAUSE 12.1 AK971502 MORTGAGE OF LEASE AK971351 TO ANZ FIDUCIARY SERVICES PTY LTD AK971571 CHANGE OF NAME AFFECTING LEASE I32839 LESSEE NOW ALPHA DISTRIBUTION MINISTERIAL HOLDING CORPORATION

A) SERVICES SHOWN HAVE BEEN DERIVED FROM VISUAL EVIDENCE APPARENT AT THE TIME OF SURVEY. SERVICES MAY EXIST WHICH ARE NOT SHOWN. THE RELEVANT SERVICE AUTHORITY SHOULD BE CONTACTED TO VERIFY THE EXISTENCE AND POSITION OF SERVICES PRIOR TO THE COMMENCEMENT OF ANY CONSTRUCTION OR EXCAVATION. B) DIAMETER, HEIGHT & SPREAD OF TREES ARE APPROXIMATE ONLY. C) LEVELS SHOWN ARE OF AUSTRALIAN HEIGHT DATUM. ORIGIN OF LEVELS: PM53243 RL 18.302 (AHD), CLASS LC D) USE STATED DIMENSIONS. DO NOT SCALE. E) THESE NOTES FORM PART OF THIS PLAN AND CANNOT BE REMOVED. F) NO COVENANTS AND/OR RESTRICTIONS HAVE BEEN INVESTIGATED

BY C & A SURVEYORS PTY LTD. AHD SURVEYED BY: TS DATUM: SURVEY DATE: 26/04/2023 DRAWN BY: DATE DRAWN: 29/04/2023 | SCALE: 1:50@A0 24874-23 | SHEET:



1 LEVEL 1 3D FLOOR PLAN VIEW

AHD AWN BM CONC D/H/S

AUSTRALIAN HEIGHT DATUM PAV AWNING BENCH MARK CONCRETE CONCRETE SURFACE DIAMETER/HEIGHT/SPREAD SC DOOR **EDGE OF CONCRETE** TEL **EAVE & GUTTER** ΤK FLOOR LEVEL GDN HYD GARDEN HYDRANT

INVERT LEVEL

NATURAL SURFACE

LAMP POLE

**PAVERS** POWER POLE REDUCED LEVEL ROOF RIDGE STAIRS SERVICE COVER STOP VALVE TELSTRA PIT TOP OF KERB TOP OF WALL SERVICE VALVE VEHICLE CROSSING WM WATER METER WS WT WINDOW SILL TOP OF WINDOW

NOTE: THIS SURVEY WAS COMPLETED USING LASER SCANNING TECHNOLOGY AND CONVENTIONAL SURVEY EQUIPMENT. THE DATA WAS ACCURATE AT TIME OF SURVEY TO A TOLERANCE OF ±5MM

THIS PLAN AND THE INFORMATION CONTAINED HEREIN REMAINS THE PROPERTY OF C & A SURVEYORS NSW PTY LTD. IT MUST NOT BE COPIED IN WHOLE OR PART, AND IS NOT TO BE USED FOR ANY PURPOSE OTHER THAN FOR THAT WHICH IT HAS BEEN PREPARED, WITHOUT WRITTEN CONSENT OF C & A SURVEYORS NSW PTY LTD. THIS PLAN HAS BEEN PREPARED FOR THE SOLE USE OF THE INSTRUCTING PARTY

C & A SURVEYORS NSW P/L Ph: 9630 9299 Fax: 9638 1199 30 GROSE STREET, PARRAMATTA NSW 2151 info@candasurveyors.com.au www.candasurveyors.com.au

DETAIL AND IDENTIFICATION SURVEY, FLOOR PLANS, ELEVATIONS & 3D MODEL OF LOT 3 ON DP547558 AT 8-24 KIPPAX STREET SURRY HILLS

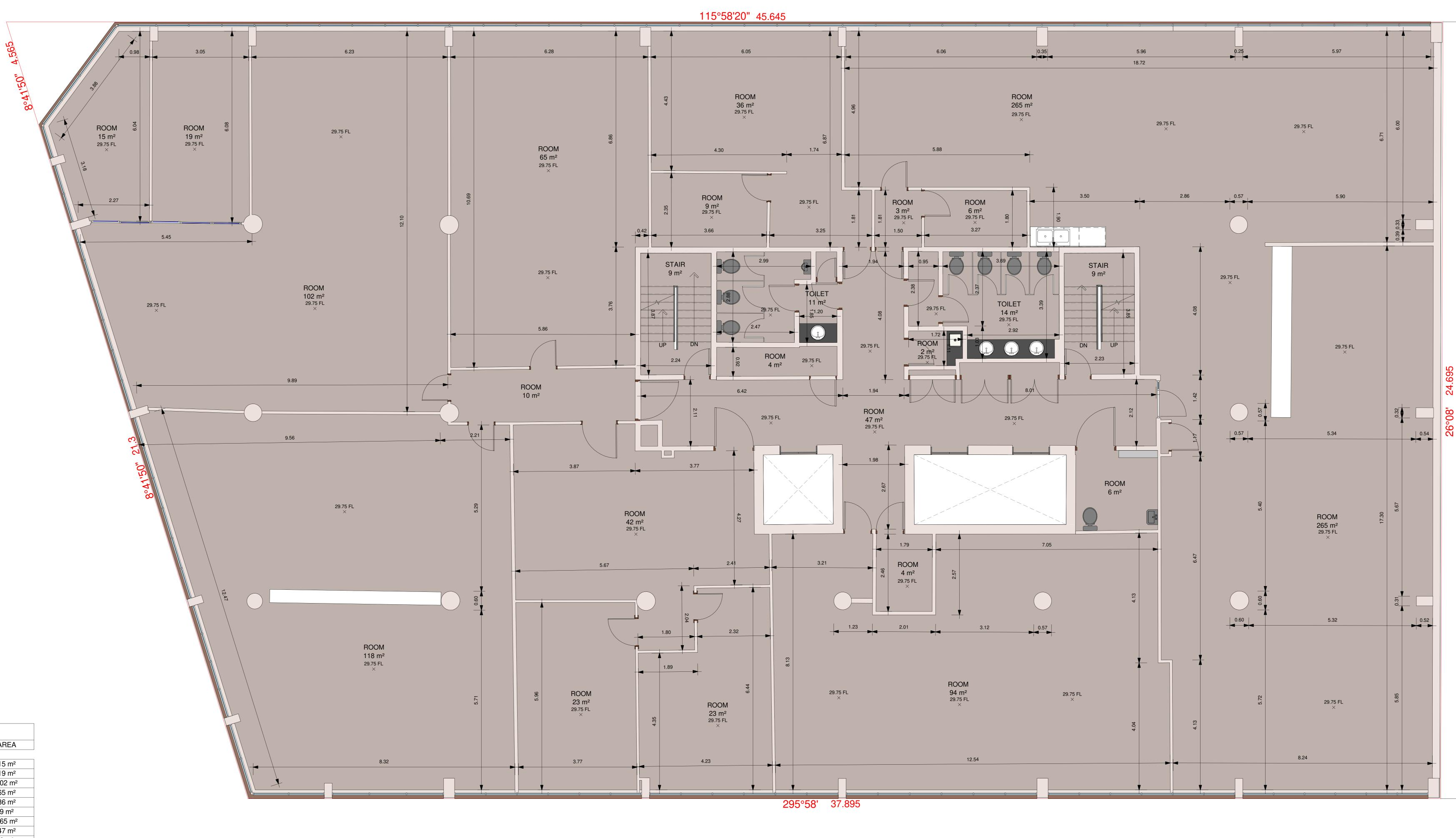
INSTRUCTING PARTY: 05/06/2023			
Revision No.	Description	Date	
01	DETAIL/IDENT SURVEY, FLOOR PLANS, ELEVATIONS & 3D MODEL	09/05/2023	
02			
03			
0.4			

SECOND SCHEDULE (4 NOTIFICATIONS) AS SEARCHED ON 24/04/2023 1. RESERVATIONS AND CONDITIONS IN THE CROWN GRANT(S) 2. LAND EXCLUDES THE ROAD(S) SHOWN IN DP 553194 3. PREMISES KNOWN AS 8 - 24 KIPPAX STREET, SURRY HILLS 4. I32839 LEASE TO SYDNEY ELECTRICITY OF PART BEING SUBSTATION NO.3164 TOGETHER WITH RIGHT OF WAY SHOWN IN PLAN WITH M695704. EXPIRES 31.8.2041 AK971351 LEASE OF LEASE I32839 TO BLUE ASSET PARTNER PTY LTD, ERIC ALPHA ASSET CORPORATION 1 PTY LTD, ERIC ALPHA ASSET CORPORATION 2 PTY LTD, ERIC ALPHA ASSET CORPORATION 3 PTY LTD & ERIC ALPHA ASSET CORPORATION 4 PTY LTD EXPIRES: SEE DEALING. CLAUSE 2.3 (b) (ii). AK971352 LEASE OF LEASE AK971351 TO BLUE OP PARTNER PTY LTD, ERIC ALPHA OPERATOR CORPORATION 1 PTY LTD, ERIC ALPHA OPERATOR CORPORATION 2 PTY LTD, ERIC ALPHA OPERATOR CORPORATION 3 PTY LTD & ERIC ALPHA OPERATOR CORPORATION 4 PTY LTD EXPIRES: SEE DEALING. CLAUSE 12.1 AK971502 MORTGAGE OF LEASE AK971351 TO ANZ FIDUCIARY SERVICES PTY LTD

AK971571 CHANGE OF NAME AFFECTING LEASE I32839 LESSEE NOW ALPHA DISTRIBUTION MINISTERIAL HOLDING CORPORATION

A) SERVICES SHOWN HAVE BEEN DERIVED FROM VISUAL EVIDENCE APPARENT AT THE TIME OF SURVEY. SERVICES MAY EXIST WHICH ARE NOT SHOWN. THE RELEVANT SERVICE AUTHORITY SHOULD BE CONTACTED TO VERIFY THE EXISTENCE AND POSITION OF SERVICES PRIOR TO THE COMMENCEMENT OF ANY CONSTRUCTION OR EXCAVATION. B) DIAMETER, HEIGHT & SPREAD OF TREES ARE APPROXIMATE ONLY. C) LEVELS SHOWN ARE OF AUSTRALIAN HEIGHT DATUM. ORIGIN OF LEVELS: PM53243 RL 18.302 (AHD), CLASS LC D) USE STATED DIMENSIONS. DO NOT SCALE. E) THESE NOTES FORM PART OF THIS PLAN AND CANNOT BE REMOVED. F) NO COVENANTS AND/OR RESTRICTIONS HAVE BEEN INVESTIGATED

BY C & A SURVEYORS PTY LTD. AHD SURVEYED BY: TS DATUM: SURVEY DATE: 26/04/2023 DRAWN BY: DATE DRAWN: 29/04/2023 | SCALE: @A0 24874-23 | SHEET:



LEVEL 2 AREA AREA LEVEL LEVEL 2
LEVEL 2 ROOM ROOM 36 m<sup>2</sup> 9 m<sup>2</sup> ROOM ROOM 265 m<sup>2</sup> ROOM 47 m² ROOM 2 m<sup>2</sup> ROOM 6 m<sup>2</sup> 3 m<sup>2</sup> 4 m<sup>2</sup> 10 m<sup>2</sup> ROOM ROOM ROOM LEVEL 2 **ROOM** 42 m<sup>2</sup> LEVEL 2 ROOM 23 m<sup>2</sup> LEVEL 2 ROOM 23 m<sup>2</sup> LEVEL 2 **ROOM** 118 m<sup>2</sup> LEVEL 2 **ROOM** 94 m<sup>2</sup> LEVEL 2 ROOM  $4 \text{ m}^2$ LEVEL 2 ROOM  $6 \text{ m}^2$ LEVEL 2 9 m² LEVEL 2 **STAIR**  $9 \text{ m}^2$ LEVEL 2 **TOILET** 11 m<sup>2</sup> LEVEL 2 TOILET 14 m<sup>2</sup>

LEGEND: AUSTRALIAN HEIGHT DATUM PAV AHD AWN **AWNING** BENCH MARK CONC CONCRETE CONCRETE SURFACE D/H/S DIAMETER/HEIGHT/SPREAD SC DOOR EDGE OF CONCRETE TEL EAVE & GUTTER TK FLOOR LEVEL GARDEN HYD HYDRANT

**PAVERS POWER POLE** REDUCED LEVEL ROOF RIDGE STAIRS SERVICE COVER STOP VALVE TELSTRA PIT TOP OF KERB TOP OF WALL SERVICE VALVE VEHICLE CROSSING WM WATER METER WS WT WINDOW SILL NATURAL SURFACE TOP OF WINDOW

1 LEVEL 2 FLOOR PLAN
1:50

AK971502 MORTGAGE OF LEASE AK971351 TO ANZ FIDUCIARY SERVICES PTY LTD AK971571 CHANGE OF NAME AFFECTING LEASE I32839 LESSEE NOW ALPHA DISTRIBUTION MINISTERIAL HOLDING CORPORATION

PTY LTD EXPIRES: SEE DEALING. CLAUSE 12.1

SECOND SCHEDULE (4 NOTIFICATIONS) AS SEARCHED ON 24/04/2023

1. RESERVATIONS AND CONDITIONS IN THE CROWN GRANT(S)

3. PREMISES KNOWN AS 8 - 24 KIPPAX STREET, SURRY HILLS

SUBSTATION NO.3164 TOGETHER WITH RIGHT OF WAY SHOWN IN

AK971351 LEASE OF LEASE I32839 TO BLUE ASSET PARTNER PTY LTD, ERIC ALPHA ASSET CORPORATION 1 PTY LTD, ERIC ALPHA

ASSET CORPORATION 2 PTY LTD, ERIC ALPHA ASSET CORPORATION

3 PTY LTD & ERIC ALPHA ASSET CORPORATION 4 PTY LTD EXPIRES:

AK971352 LEASE OF LEASE AK971351 TO BLUE OP PARTNER PTY

OPERATOR CORPORATION 2 PTY LTD, ERIC ALPHA OPERATOR CORPORATION 3 PTY LTD & ERIC ALPHA OPERATOR CORPORATION 4

LTD, ERIC ALPHA OPERATOR CORPORATION 1 PTY LTD, ERIC ALPHA

2. LAND EXCLUDES THE ROAD(S) SHOWN IN DP 553194

PLAN WITH M695704. EXPIRES 31.8.2041

SEE DEALING. CLAUSE 2.3 (b) (ii).

BY C & A SURVEYORS PTY LTD.

4. I32839 LEASE TO SYDNEY ELECTRICITY OF PART BEING

A) SERVICES SHOWN HAVE BEEN DERIVED FROM VISUAL EVIDENCE APPARENT AT THE TIME OF SURVEY. SERVICES MAY EXIST WHICH ARE NOT SHOWN. THE RELEVANT SERVICE AUTHORITY SHOULD BE CONTACTED TO VERIFY THE EXISTENCE AND POSITION OF SERVICES PRIOR TO THE COMMENCEMENT OF ANY CONSTRUCTION OR EXCAVATION. B) DIAMETER, HEIGHT & SPREAD OF TREES ARE APPROXIMATE ONLY. C) LEVELS SHOWN ARE OF AUSTRALIAN HEIGHT DATUM. ORIGIN OF LEVELS: PM53243 RL 18.302 (AHD), CLASS LC D) USE STATED DIMENSIONS. DO NOT SCALE. E) THESE NOTES FORM PART OF THIS PLAN AND CANNOT BE REMOVED. F) NO COVENANTS AND/OR RESTRICTIONS HAVE BEEN INVESTIGATED

THIS PLAN AND THE INFORMATION CONTAINED HEREIN REMAINS THE PROPERTY OF C & A SURVEYORS NSW PTY LTD. IT MUST NOT BE COPIED IN WHOLE OR PART, AND IS NOT TO BE USED FOR ANY PURPOSE OTHER THAN FOR THAT WHICH IT HAS BEEN PREPARED, WITHOUT WRITTEN CONSENT OF C & A SURVEYORS NSW PTY LTD. THIS PLAN HAS BEEN PREPARED FOR THE SOLE USE OF THE INSTRUCTING PARTY

INVERT LEVEL

LAMP POLE

www.candasurveyors.com.au

C & A SURVEYORS NSW P/L Ph: 9630 9299 Fax: 9638 1199 30 GROSE STREET, PARRAMATTA NSW 2151 info@candasurveyors.com.au

TO A TOLERANCE OF ±5MM

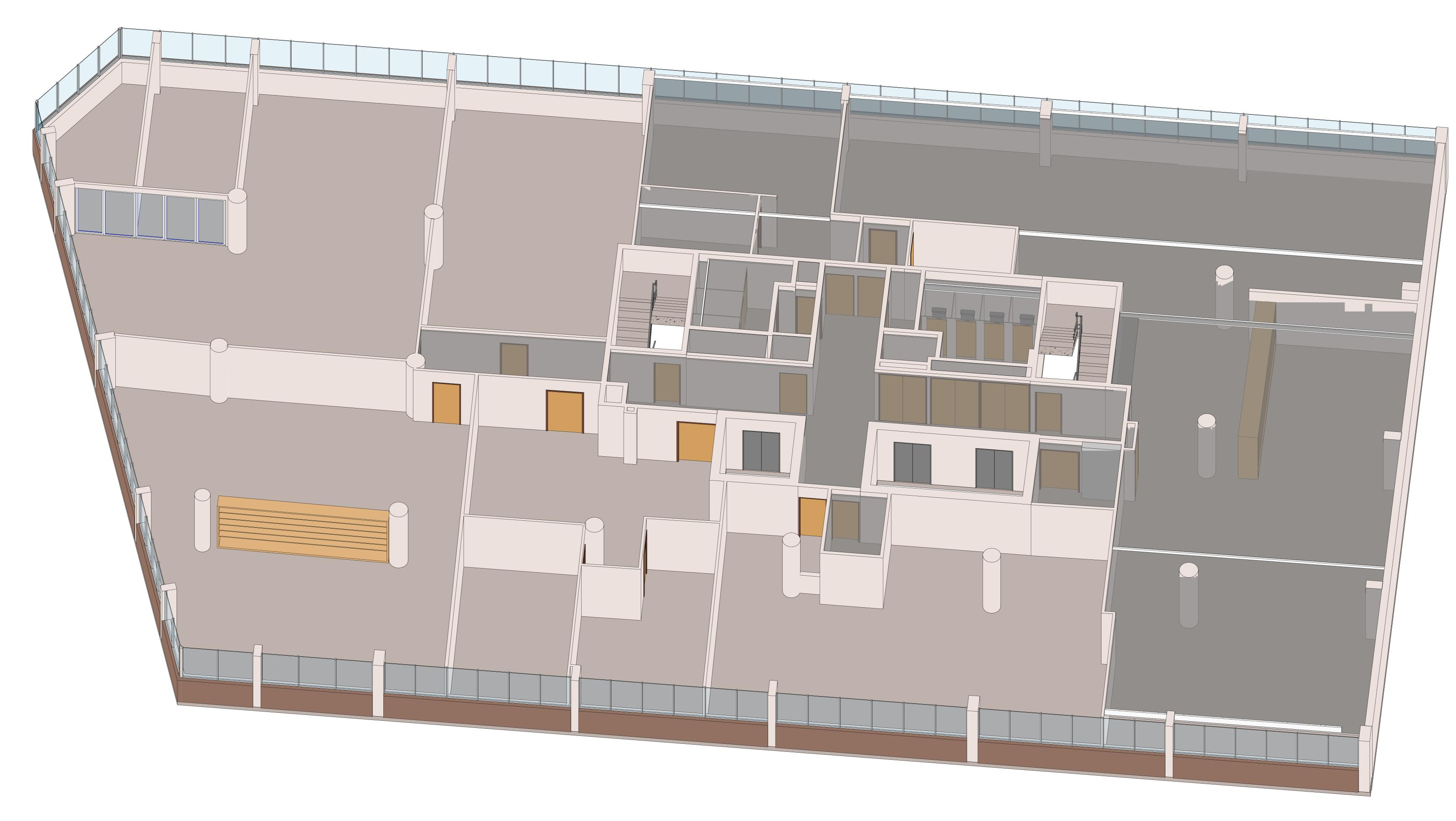
NOTE: THIS SURVEY WAS COMPLETED USING LASER SCANNING TECHNOLOGY AND

CONVENTIONAL SURVEY EQUIPMENT. THE DATA WAS ACCURATE AT TIME OF SURVEY

DETAIL AND IDENTIFICATION SURVEY, FLOOR PLANS, ELEVATIONS & 3D MODEL OF LOT 3 ON DP547558 AT 8-24 KIPPAX STREET SURRY HILLS

INSTRUC	INSTRUCTING PARTY: 05/06/2023			
Revision No.	Description	Date		
01	DETAIL/IDENT SURVEY, FLOOR PLANS, ELEVATIONS & 3D MODEL	09/05/2023		
02				
03				
04				

AHD | SURVEYED BY: TS DATUM: SURVEY DATE: 26/04/2023 DRAWN BY: DATE DRAWN: 29/04/2023 | SCALE: 1:50@A0 24874-23 | SHEET:



1 LEVEL 2 3D FLOOR PLAN VIEW

## AUSTRALIAN HEIGHT DATUM PAV **PAVERS** AHD AWN BM POWER POLE AWNING REDUCED LEVEL BENCH MARK ROOF RIDGE CONC CONCRETE STAIRS CONCRETE SURFACE D/H/S DIAMETER/HEIGHT/SPREAD SC SERVICE COVER DOOR STOP VALVE EDGE OF CONCRETE TEL TELSTRA PIT **EAVE & GUTTER** TOP OF KERB TK FLOOR LEVEL TOP OF WALL GARDEN SERVICE VALVE HYD HYDRANT VEHICLE CROSSING INVERT LEVEL WATER METER WM

WS WT

WINDOW SILL

TOP OF WINDOW

NOTE: THIS SURVEY WAS COMPLETED USING LASER SCANNING TECHNOLOGY AND CONVENTIONAL SURVEY EQUIPMENT. THE DATA WAS ACCURATE AT TIME OF SURVEY TO A TOLERANCE OF ±5MM

THIS PLAN AND THE INFORMATION CONTAINED HEREIN REMAINS THE PROPERTY OF C & A SURVEYORS NSW PTY LTD. IT MUST NOT BE COPIED IN WHOLE OR PART, AND IS NOT TO BE USED FOR ANY PURPOSE OTHER THAN FOR THAT WHICH IT HAS BEEN PREPARED, WITHOUT WRITTEN CONSENT OF C & A SURVEYORS NSW PTY LTD. THIS PLAN HAS BEEN PREPARED FOR THE SOLE USE OF THE INSTRUCTING PARTY

LAMP POLE

NATURAL SURFACE

C & A SURVEYORS NSW P/L Ph: 9630 9299 Fax: 9638 1199 30 GROSE STREET, PARRAMATTA NSW 2151 info@candasurveyors.com.au www.candasurveyors.com.au

DETAIL AND IDENTIFICATION SURVEY, FLOOR PLANS, ELEVATIONS & 3D MODEL OF LOT 3 ON DP547558 AT 8-24 KIPPAX STREET SURRY HILLS

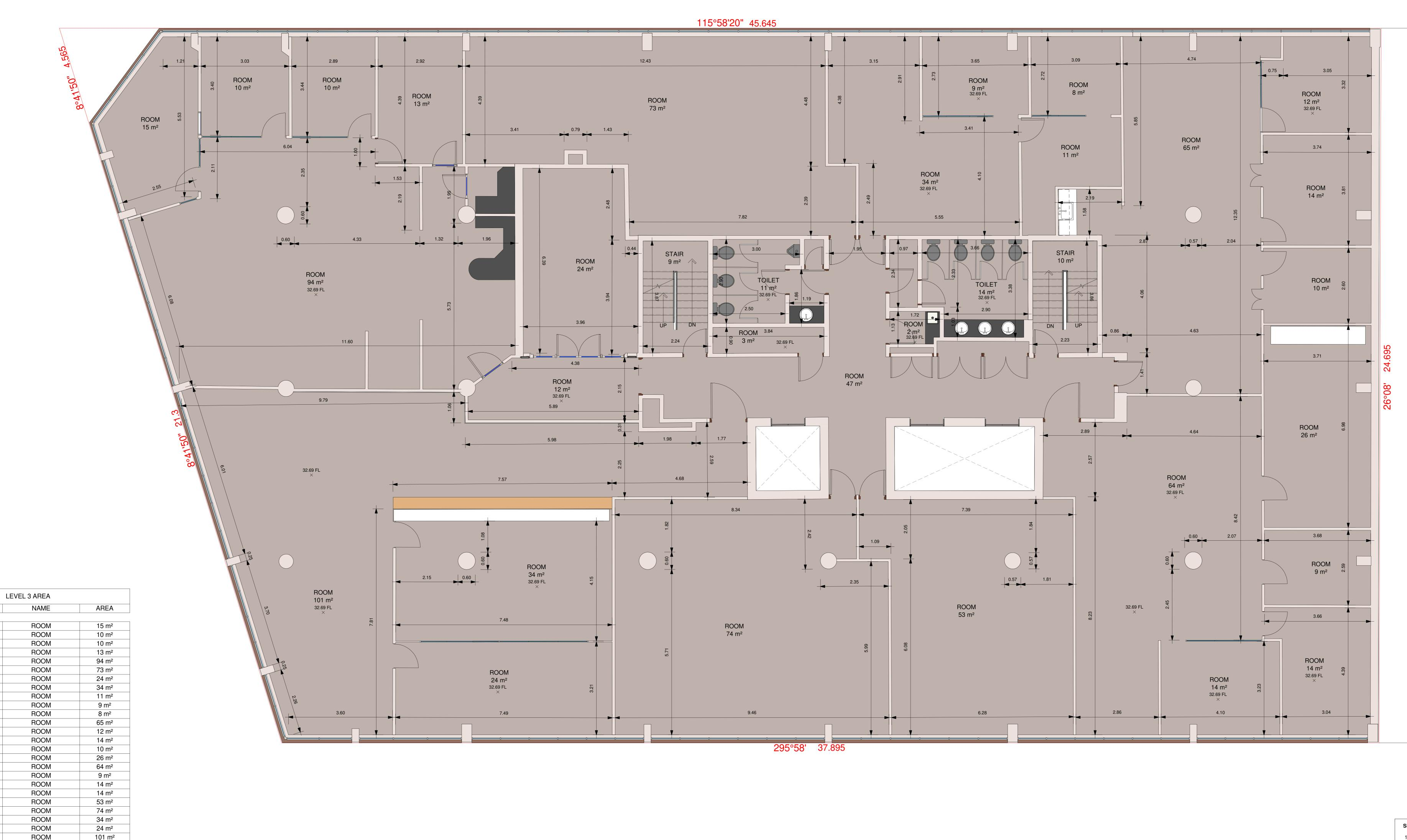
INSTRUCTING PARTY: 05/06/2023		
Revision No.	Description	Date
01	DETAIL/IDENT SURVEY, FLOOR PLANS, ELEVATIONS & 3D MODEL	09/05/2023
02		
03		
04		

## SECOND SCHEDULE (4 NOTIFICATIONS) AS SEARCHED ON 24/04/2023

- 1. RESERVATIONS AND CONDITIONS IN THE CROWN GRANT(S) 2. LAND EXCLUDES THE ROAD(S) SHOWN IN DP 553194 3. PREMISES KNOWN AS 8 - 24 KIPPAX STREET, SURRY HILLS 4. I32839 LEASE TO SYDNEY ELECTRICITY OF PART BEING SUBSTATION NO.3164 TOGETHER WITH RIGHT OF WAY SHOWN IN PLAN WITH M695704. EXPIRES 31.8.2041 AK971351 LEASE OF LEASE I32839 TO BLUE ASSET PARTNER PTY LTD, ERIC ALPHA ASSET CORPORATION 1 PTY LTD, ERIC ALPHA ASSET CORPORATION 2 PTY LTD, ERIC ALPHA ASSET CORPORATION 3 PTY LTD & ERIC ALPHA ASSET CORPORATION 4 PTY LTD EXPIRES: SEE DEALING. CLAUSE 2.3 (b) (ii). AK971352 LEASE OF LEASE AK971351 TO BLUE OP PARTNER PTY LTD, ERIC ALPHA OPERATOR CORPORATION 1 PTY LTD, ERIC ALPHA OPERATOR CORPORATION 2 PTY LTD, ERIC ALPHA OPERATOR CORPORATION 3 PTY LTD & ERIC ALPHA OPERATOR CORPORATION 4 PTY LTD EXPIRES: SEE DEALING. CLAUSE 12.1 AK971502 MORTGAGE OF LEASE AK971351 TO ANZ FIDUCIARY
- SERVICES PTY LTD AK971571 CHANGE OF NAME AFFECTING LEASE I32839 LESSEE NOW ALPHA DISTRIBUTION MINISTERIAL HOLDING CORPORATION

A) SERVICES SHOWN HAVE BEEN DERIVED FROM VISUAL EVIDENCE APPARENT AT THE TIME OF SURVEY. SERVICES MAY EXIST WHICH ARE NOT SHOWN. THE RELEVANT SERVICE AUTHORITY SHOULD BE CONTACTED TO VERIFY THE EXISTENCE AND POSITION OF SERVICES PRIOR TO THE COMMENCEMENT OF ANY CONSTRUCTION OR EXCAVATION. B) DIAMETER, HEIGHT & SPREAD OF TREES ARE APPROXIMATE ONLY. C) LEVELS SHOWN ARE OF AUSTRALIAN HEIGHT DATUM. ORIGIN OF LEVELS: PM53243 RL 18.302 (AHD), CLASS LC D) USE STATED DIMENSIONS. DO NOT SCALE. E) THESE NOTES FORM PART OF THIS PLAN AND CANNOT BE REMOVED. F) NO COVENANTS AND/OR RESTRICTIONS HAVE BEEN INVESTIGATED

BY C & A SURVEYORS PTY LTD. AHD | SURVEYED BY: TS DATUM: SURVEY DATE: 26/04/2023 DRAWN BY: DATE DRAWN: 29/04/2023 | SCALE: @A0 24874-23 | SHEET:



1 LEVEL 3 FLOOR PLAN
1:50

VEHICLE CROSSING NOTE: THIS SURVEY WAS COMPLETED USING LASER SCANNING TECHNOLOGY AND CONVENTIONAL SURVEY EQUIPMENT. THE DATA WAS ACCURATE AT TIME OF SURVEY TO A TOLERANCE OF ±5MM

THIS PLAN AND THE INFORMATION CONTAINED HEREIN REMAINS THE PROPERTY OF C & A SURVEYORS NSW PTY LTD. IT MUST NOT BE COPIED IN WHOLE OR PART, AND IS NOT TO BE USED FOR ANY PURPOSE OTHER THAN FOR THAT WHICH IT HAS BEEN PREPARED, WITHOUT WRITTEN CONSENT OF C & A SURVEYORS NSW PTY LTD. THIS PLAN HAS BEEN PREPARED FOR THE SOLE USE OF THE INSTRUCTING PARTY

ROOM

**ROOM** 

ROOM

ROOM

**STAIR** 

**STAIR** 

**TOILET** 

TOILET

TEL

TK

WM

WS WT

AUSTRALIAN HEIGHT DATUM PAV

DIAMETER/HEIGHT/SPREAD SC

12 m<sup>2</sup>

47 m<sup>2</sup>

2 m<sup>2</sup>

 $3 \text{ m}^2$ 

9 m²

10 m<sup>2</sup>

14 m²

11 m<sup>2</sup>

**PAVERS** 

STAIRS

**POWER POLE** 

ROOF RIDGE

STOP VALVE

TELSTRA PIT

TOP OF KERB

TOP OF WALL

SERVICE VALVE

WATER METER

TOP OF WINDOW

WINDOW SILL

REDUCED LEVEL

SERVICE COVER

LEVEL

LEVEL 3 LEVEL 3

LEVEL 3

LEVEL 3

LEVEL 3

LEVEL 3

LEVEL 3

LEVEL 3

LEVEL 3

LEVEL 3

LEVEL 3

LEVEL 3 LEVEL 3 LEVEL 3

LEVEL 3

LEVEL 3

LEVEL 3

LEVEL 3

LEVEL 3

LEVEL 3

LEVEL 3

LEVEL 3

LEVEL 3

LEVEL 3

LEVEL 3

LEGEND:

AHD AWN

CONC

D/H/S

HYD

**AWNING** 

DOOR

BENCH MARK

CONCRETE SURFACE

EDGE OF CONCRETE

NATURAL SURFACE

EAVE & GUTTER

FLOOR LEVEL

INVERT LEVEL

LAMP POLE

GARDEN

HYDRANT

CONCRETE

C & A SURVEYORS NSW P/L Ph: 9630 9299 Fax: 9638 1199 30 GROSE STREET, PARRAMATTA NSW 2151 info@candasurveyors.com.au www.candasurveyors.com.au

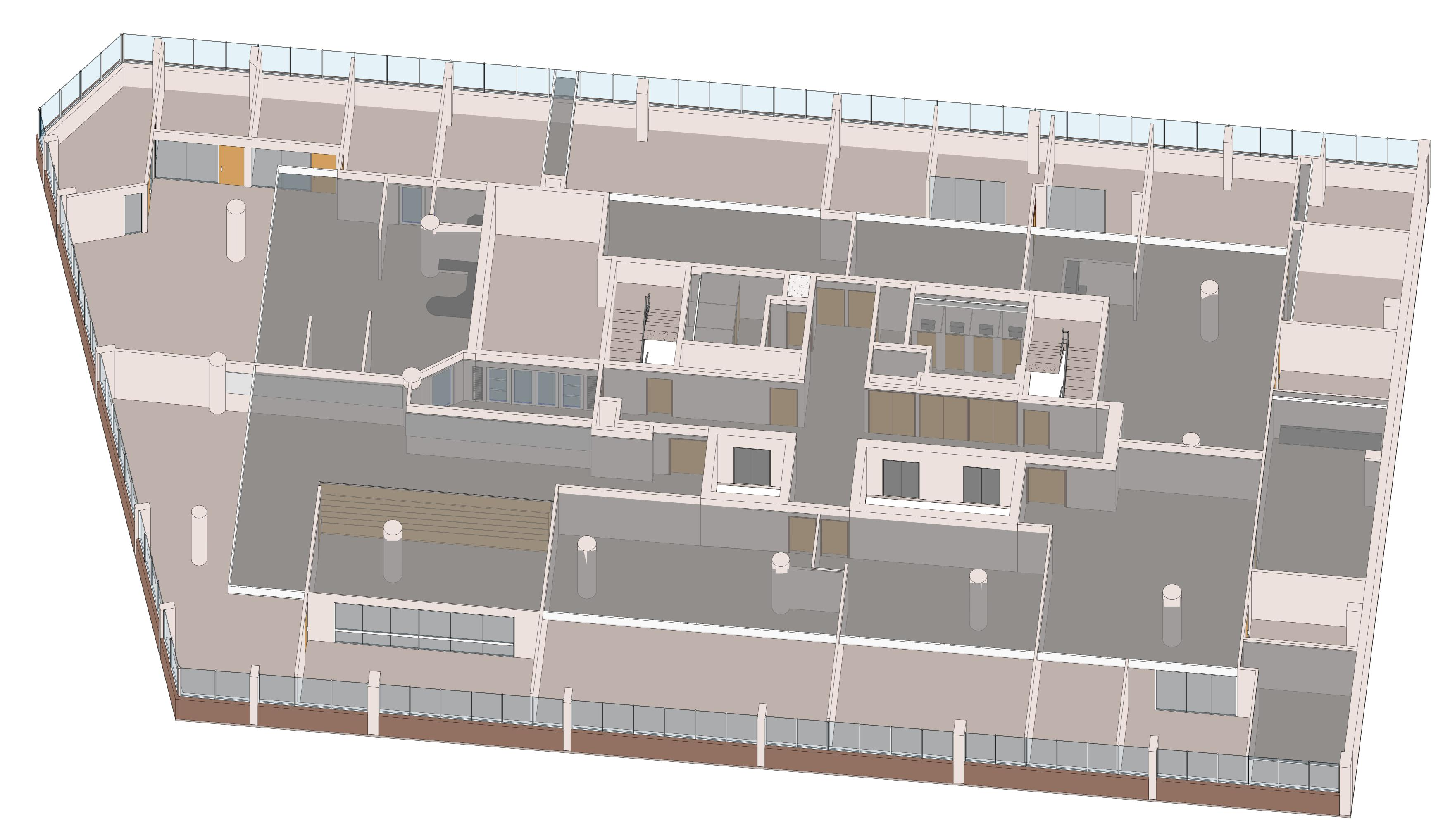
DETAIL AND IDENTIFICATION SURVEY, FLOOR PLANS, ELEVATIONS & 3D MODEL OF LOT 3 ON DP547558 AT 8-24 KIPPAX STREET SURRY HILLS

INSTRUCTING PARTY: 05/06/2023 Revision No. Date DETAIL/IDENT SURVEY, FLOOR PLANS, ELEVATIONS & 3D MODEL 09/05/2023 SECOND SCHEDULE (4 NOTIFICATIONS) AS SEARCHED ON 24/04/2023 1. RESERVATIONS AND CONDITIONS IN THE CROWN GRANT(S) 2. LAND EXCLUDES THE ROAD(S) SHOWN IN DP 553194 3. PREMISES KNOWN AS 8 - 24 KIPPAX STREET, SURRY HILLS 4. I32839 LEASE TO SYDNEY ELECTRICITY OF PART BEING SUBSTATION NO.3164 TOGETHER WITH RIGHT OF WAY SHOWN IN PLAN WITH M695704. EXPIRES 31.8.2041 AK971351 LEASE OF LEASE I32839 TO BLUE ASSET PARTNER PTY LTD, ERIC ALPHA ASSET CORPORATION 1 PTY LTD, ERIC ALPHA ASSET CORPORATION 2 PTY LTD, ERIC ALPHA ASSET CORPORATION 3 PTY LTD & ERIC ALPHA ASSET CORPORATION 4 PTY LTD EXPIRES: SEE DEALING. CLAUSE 2.3 (b) (ii). AK971352 LEASE OF LEASE AK971351 TO BLUE OP PARTNER PTY LTD, ERIC ALPHA OPERATOR CORPORATION 1 PTY LTD, ERIC ALPHA OPERATOR CORPORATION 2 PTY LTD, ERIC ALPHA OPERATOR CORPORATION 3 PTY LTD & ERIC ALPHA OPERATOR CORPORATION 4

PTY LTD EXPIRES: SEE DEALING. CLAUSE 12.1 AK971502 MORTGAGE OF LEASE AK971351 TO ANZ FIDUCIARY SERVICES PTY LTD AK971571 CHANGE OF NAME AFFECTING LEASE I32839 LESSEE NOW ALPHA DISTRIBUTION MINISTERIAL HOLDING CORPORATION

A) SERVICES SHOWN HAVE BEEN DERIVED FROM VISUAL EVIDENCE APPARENT AT THE TIME OF SURVEY. SERVICES MAY EXIST WHICH ARE NOT SHOWN. THE RELEVANT SERVICE AUTHORITY SHOULD BE CONTACTED TO VERIFY THE EXISTENCE AND POSITION OF SERVICES PRIOR TO THE COMMENCEMENT OF ANY CONSTRUCTION OR EXCAVATION. B) DIAMETER, HEIGHT & SPREAD OF TREES ARE APPROXIMATE ONLY. C) LEVELS SHOWN ARE OF AUSTRALIAN HEIGHT DATUM. ORIGIN OF LEVELS: PM53243 RL 18.302 (AHD), CLASS LC D) USE STATED DIMENSIONS. DO NOT SCALE. E) THESE NOTES FORM PART OF THIS PLAN AND CANNOT BE REMOVED. F) NO COVENANTS AND/OR RESTRICTIONS HAVE BEEN INVESTIGATED

BY C & A SURVEYORS PTY LTD. AHD | SURVEYED BY: TS DATUM: SURVEY DATE: 26/04/2023 DRAWN BY: DATE DRAWN: 29/04/2023 | SCALE: 1:50@A0 24874-23 | SHEET:



1 LEVEL 3 3D FLOOR PLAN VIEW

AUSTRALIAN HEIGHT DATUM PAV **PAVERS** AHD AWN BM POWER POLE AWNING REDUCED LEVEL BENCH MARK ROOF RIDGE CONC CONCRETE STAIRS CONCRETE SURFACE D/H/S DIAMETER/HEIGHT/SPREAD SC SERVICE COVER DOOR STOP VALVE **EDGE OF CONCRETE** TEL TELSTRA PIT **EAVE & GUTTER** TOP OF KERB TK FLOOR LEVEL TOP OF WALL GARDEN SERVICE VALVE HYD HYDRANT VEHICLE CROSSING INVERT LEVEL WM WATER METER LAMP POLE

WS WT WINDOW SILL

TOP OF WINDOW

**NOTE:** THIS SURVEY WAS COMPLETED USING LASER SCANNING TECHNOLOGY AND CONVENTIONAL SURVEY EQUIPMENT. THE DATA WAS ACCURATE AT TIME OF SURVEY TO A TOLERANCE OF ±5MM

THIS PLAN AND THE INFORMATION CONTAINED HEREIN REMAINS THE PROPERTY OF C & A SURVEYORS NSW PTY LTD. IT MUST NOT BE COPIED IN WHOLE OR PART, AND IS NOT TO BE USED FOR ANY PURPOSE OTHER THAN FOR THAT WHICH IT HAS BEEN PREPARED, WITHOUT WRITTEN CONSENT OF C & A SURVEYORS NSW PTY LTD. THIS PLAN HAS BEEN PREPARED FOR THE SOLE USE OF THE INSTRUCTING PARTY

NATURAL SURFACE

C & A SURVEYORS NSW P/L
Ph: 9630 9299 Fax: 9638 1199
30 GROSE STREET,
PARRAMATTA NSW 2151
info@candasurveyors.com.au
www.candasurveyors.com.au

DETAIL AND IDENTIFICATION SURVEY, FLOOR PLANS, ELEVATIONS & 3D MODEL OF LOT 3 ON DP547558 AT 8-24 KIPPAX STREET SURRY HILLS

NSTRUCTING PARTY: 05/06/2023			
Revision No.	Description	Date	
1	DETAIL/IDENT SURVEY, FLOOR PLANS, ELEVATIONS & 3D MODEL	09/05/2023	
2			
3			
1			

SECOND SCHEDULE (4 NOTIFICATIONS) AS SEARCHED ON 24/04/2023

1. RESERVATIONS AND CONDITIONS IN THE CROWN GRANT(S)
2. LAND EXCLUDES THE ROAD(S) SHOWN IN DP 553194
3. PREMISES KNOWN AS 8 - 24 KIPPAX STREET, SURRY HILLS
4. I32839 LEASE TO SYDNEY ELECTRICITY OF PART BEING

 PREMISES KNOWN AS 8 - 24 KIPPAX STREET, SURRY HILLS
 I32839 LEASE TO SYDNEY ELECTRICITY OF PART BEING SUBSTATION NO.3164 TOGETHER WITH RIGHT OF WAY SHOWN IN PLAN WITH M695704. EXPIRES 31.8.2041 AK971351 LEASE OF LEASE I32839 TO BLUE ASSET PARTNER PTY LTD, ERIC ALPHA ASSET CORPORATION 1 PTY LTD, ERIC ALPHA ASSET CORPORATION 2 PTY LTD, ERIC ALPHA ASSET CORPORATION 3 PTY LTD & ERIC ALPHA ASSET CORPORATION 4 PTY LTD EXPIRES: SEE DEALING. CLAUSE 2.3 (b) (ii). AK971352 LEASE OF LEASE AK971351 TO BLUE OP PARTNER PTY LTD, ERIC ALPHA OPERATOR CORPORATION 1 PTY LTD, ERIC ALPHA OPERATOR CORPORATION 2 PTY LTD, ERIC ALPHA OPERATOR CORPORATION 3 PTY LTD & ERIC ALPHA OPERATOR CORPORATION 4 PTY LTD EXPIRES: SEE DEALING. CLAUSE 12.1 AK971502 MORTGAGE OF LEASE AK971351 TO ANZ FIDUCIARY

SERVICES PTY LTD AK971571 CHANGE OF NAME AFFECTING LEASE I32839 LESSEE NOW ALPHA DISTRIBUTION MINISTERIAL HOLDING CORPORATION

NOTES:

A) SERVICES SHOWN HAVE BEEN DERIVED FROM VISUAL EVIDENCE APPARENT AT THE TIME OF SURVEY. SERVICES MAY EXIST WHICH ARE NOT SHOWN. THE RELEVANT SERVICE AUTHORITY SHOULD BE CONTACTED TO VERIFY THE EXISTENCE AND POSITION OF SERVICES PRIOR TO THE COMMENCEMENT OF ANY CONSTRUCTION OR EXCAVATION.

B) DIAMETER, HEIGHT & SPREAD OF TREES ARE APPROXIMATE ONLY.

C) LEVELS SHOWN ARE OF AUSTRALIAN HEIGHT DATUM.

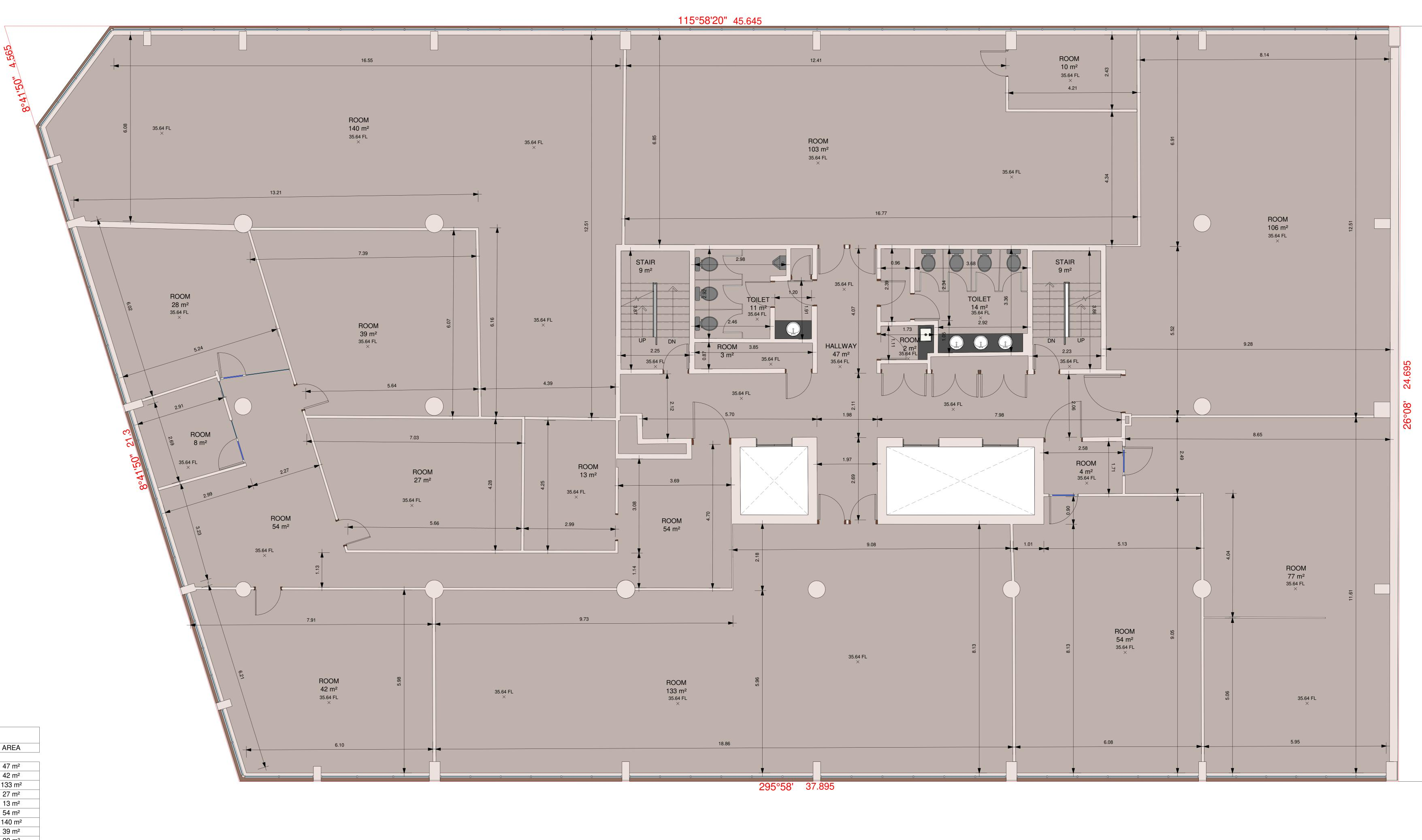
ORIGIN OF LEVELS: PM53243 RL 18.302 (AHD), CLASS LC

D) USE STATED DIMENSIONS. DO NOT SCALE.

E) THESE NOTES FORM PART OF THIS PLAN AND CANNOT BE REMOVED.

F) NO COVENANTS AND/OR RESTRICTIONS HAVE BEEN INVESTIGATED

DATUM: AHD SURVEYOR BY: TS
SURVEY DATE: 26/04/2023 DRAWN BY: DT
DATE DRAWN: 29/04/2023 SCALE: @A0
REFERENCE: 24874-23 SHEET: 14 OF 34



HALLWAY ROOM 42 m<sup>2</sup> ROOM 27 m<sup>2</sup> LEVEL 4 ROOM 13 m<sup>2</sup> LEVEL 4 ROOM ROOM 140 m<sup>2</sup> ROOM 28 m<sup>2</sup> 8 m<sup>2</sup> 103 m<sup>2</sup> LEVEL 4 ROOM LEVEL 4 LEVEL 4 ROOM ROOM LEVEL 4 ROOM 10 m² LEVEL 4 ROOM 106 m<sup>2</sup> LEVEL 4 ROOM  $77 \text{ m}^2$ LEVEL 4 ROOM 54 m<sup>2</sup> LEVEL 4 ROOM 2 m<sup>2</sup> LEVEL 4 ROOM  $3 \text{ m}^2$ LEVEL 4 ROOM  $4 \text{ m}^2$ LEVEL 4 STAIR 9 m<sup>2</sup> LEVEL 4 STAIR 9 m<sup>2</sup> LEVEL 4 TOILET

TOILET

LEVEL 4

LEVEL 4 AREA

LEGEND: AUSTRALIAN HEIGHT DATUM PAV **PAVERS** AHD AWN BM **POWER POLE** AWNING REDUCED LEVEL BENCH MARK ROOF RIDGE CONC CONCRETE STAIRS CONCRETE SURFACE D/H/S DIAMETER/HEIGHT/SPREAD SC SERVICE COVER DOOR STOP VALVE EDGE OF CONCRETE TEL TELSTRA PIT EAVE & GUTTER TOP OF KERB TK FLOOR LEVEL TOP OF WALL GARDEN SERVICE VALVE HYD HYDRANT VEHICLE CROSSING INVERT LEVEL WM WATER METER LAMP POLE

WS WT

14 m<sup>2</sup>

11 m<sup>2</sup>

WINDOW SILL

TOP OF WINDOW

1 LEVEL 4 FLOOR PLAN 1:50

ALPHA DISTRIBUTION MINISTERIAL HOLDING CORPORATION A) SERVICES SHOWN HAVE BEEN DERIVED FROM VISUAL EVIDENCE APPARENT AT THE TIME OF SURVEY. SERVICES MAY EXIST WHICH ARE NOT SHOWN. THE RELEVANT SERVICE AUTHORITY SHOULD BE CONTACTED TO VERIFY THE EXISTENCE AND POSITION OF SERVICES PRIOR TO THE

> B) DIAMETER, HEIGHT & SPREAD OF TREES ARE APPROXIMATE ONLY. C) LEVELS SHOWN ARE OF AUSTRALIAN HEIGHT DATUM. ORIGIN OF LEVELS: PM53243 RL 18.302 (AHD), CLASS LC D) USE STATED DIMENSIONS. DO NOT SCALE. E) THESE NOTES FORM PART OF THIS PLAN AND CANNOT BE REMOVED. F) NO COVENANTS AND/OR RESTRICTIONS HAVE BEEN INVESTIGATED BY C & A SURVEYORS PTY LTD.

COMMENCEMENT OF ANY CONSTRUCTION OR EXCAVATION.

SECOND SCHEDULE (4 NOTIFICATIONS) AS SEARCHED ON 24/04/2023

1. RESERVATIONS AND CONDITIONS IN THE CROWN GRANT(S)

3. PREMISES KNOWN AS 8 - 24 KIPPAX STREET, SURRY HILLS

SUBSTATION NO.3164 TOGETHER WITH RIGHT OF WAY SHOWN IN

AK971351 LEASE OF LEASE I32839 TO BLUE ASSET PARTNER PTY

ASSET CORPORATION 2 PTY LTD, ERIC ALPHA ASSET CORPORATION

3 PTY LTD & ERIC ALPHA ASSET CORPORATION 4 PTY LTD EXPIRES:

AK971352 LEASE OF LEASE AK971351 TO BLUE OP PARTNER PTY

OPERATOR CORPORATION 2 PTY LTD, ERIC ALPHA OPERATOR CORPORATION 3 PTY LTD & ERIC ALPHA OPERATOR CORPORATION 4

AK971502 MORTGAGE OF LEASE AK971351 TO ANZ FIDUCIARY

LTD, ERIC ALPHA OPERATOR CORPORATION 1 PTY LTD, ERIC ALPHA

AK971571 CHANGE OF NAME AFFECTING LEASE I32839 LESSEE NOW

LTD, ERIC ALPHA ASSET CORPORATION 1 PTY LTD, ERIC ALPHA

2. LAND EXCLUDES THE ROAD(S) SHOWN IN DP 553194

PTY LTD EXPIRES: SEE DEALING. CLAUSE 12.1

PLAN WITH M695704. EXPIRES 31.8.2041

SEE DEALING. CLAUSE 2.3 (b) (ii).

SERVICES PTY LTD

4. I32839 LEASE TO SYDNEY ELECTRICITY OF PART BEING

THIS PLAN AND THE INFORMATION CONTAINED HEREIN REMAINS THE PROPERTY OF C & A SURVEYORS NSW PTY LTD. IT MUST NOT BE COPIED IN WHOLE OR PART, AND IS NOT TO BE USED FOR ANY PURPOSE OTHER THAN FOR THAT WHICH IT HAS BEEN PREPARED, WITHOUT WRITTEN CONSENT OF C & A SURVEYORS NSW PTY LTD. THIS PLAN HAS BEEN PREPARED FOR THE SOLE USE OF THE

INSTRUCTING PARTY

NATURAL SURFACE

C & A SURVEYORS NSW P/L Ph: 9630 9299 Fax: 9638 1199 30 GROSE STREET, PARRAMATTA NSW 2151 info@candasurveyors.com.au www.candasurveyors.com.au

TO A TOLERANCE OF ±5MM

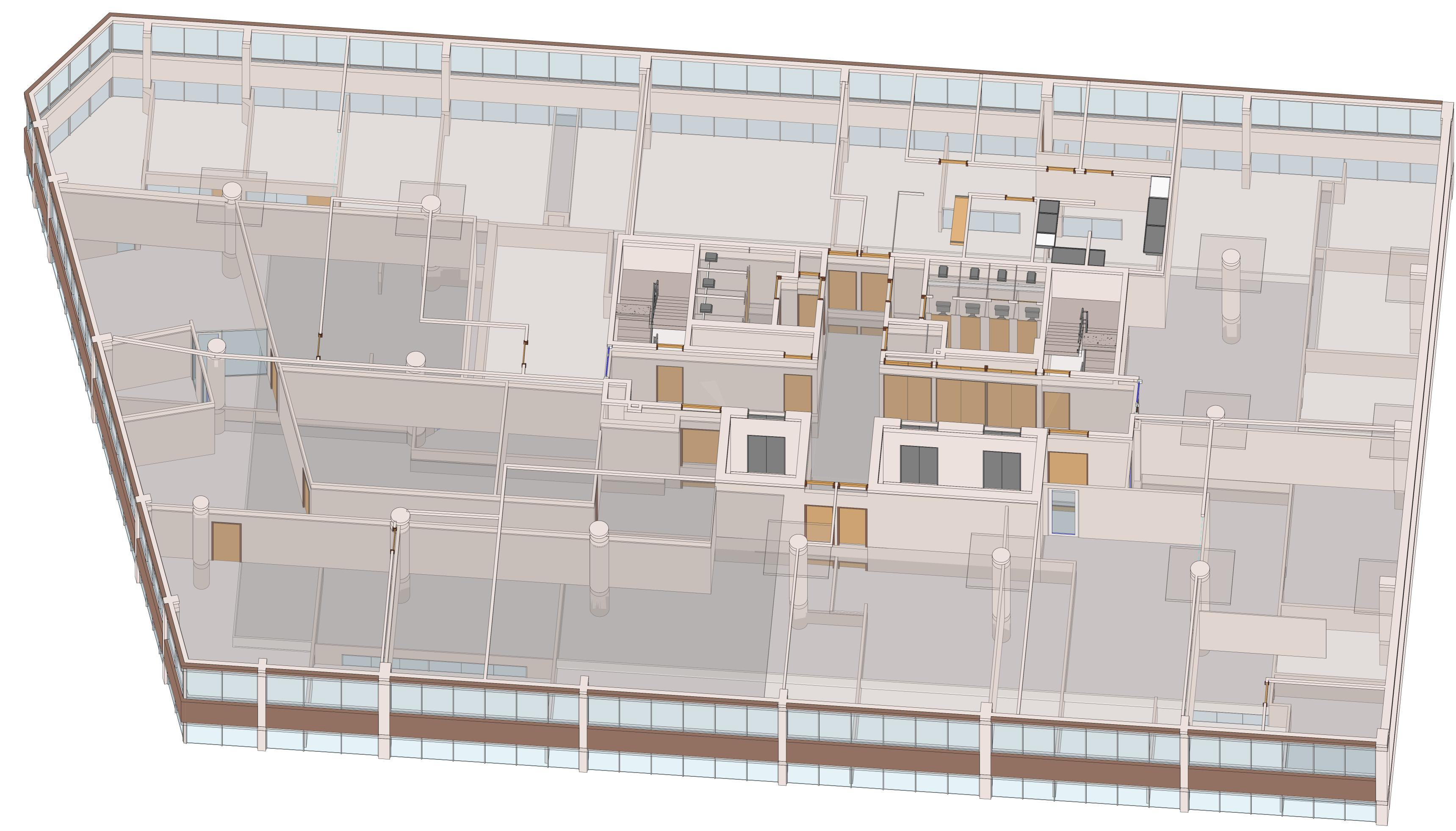
DETAIL AND IDENTIFICATION SURVEY, FLOOR PLANS, ELEVATIONS & 3D MODEL OF LOT 3 ON DP547558 AT 8-24 KIPPAX STREET SURRY HILLS

NOTE: THIS SURVEY WAS COMPLETED USING LASER SCANNING TECHNOLOGY AND

CONVENTIONAL SURVEY EQUIPMENT. THE DATA WAS ACCURATE AT TIME OF SURVEY

INSTRUCTING PARTY: 05/06/2023		
Revision No.	Description	Date
01	DETAIL/IDENT SURVEY, FLOOR PLANS, ELEVATIONS & 3D MODEL	09/05/2023
02		
03		
04		

AHD | SURVEYED BY: TS DATUM: SURVEY DATE: 26/04/2023 DRAWN BY: DATE DRAWN: 29/04/2023 | SCALE: 1:50@A0 24874-23 | SHEET:



LEVEL 4 3D FLOOR PLAN VIEW

AUSTRALIAN HEIGHT DATUM PAV **PAVERS** AHD AWN BM POWER POLE AWNING REDUCED LEVEL BENCH MARK ROOF RIDGE CONC CONCRETE STAIRS CONCRETE SURFACE D/H/S DIAMETER/HEIGHT/SPREAD SC SERVICE COVER DOOR STOP VALVE **EDGE OF CONCRETE** TEL TELSTRA PIT **EAVE & GUTTER** TOP OF KERB ΤK FLOOR LEVEL TOP OF WALL GDN HYD GARDEN SERVICE VALVE HYDRANT VEHICLE CROSSING INVERT LEVEL WM WATER METER LAMP POLE WS WT WINDOW SILL NATURAL SURFACE

NOTE: THIS SURVEY WAS COMPLETED USING LASER SCANNING TECHNOLOGY AND CONVENTIONAL SURVEY EQUIPMENT. THE DATA WAS ACCURATE AT TIME OF SURVEY TO A TOLERANCE OF ±5MM

THIS PLAN AND THE INFORMATION CONTAINED HEREIN REMAINS THE PROPERTY OF C & A SURVEYORS NSW PTY LTD. IT MUST NOT BE COPIED IN WHOLE OR PART, AND IS NOT TO BE USED FOR ANY PURPOSE OTHER THAN FOR THAT WHICH IT HAS BEEN PREPARED, WITHOUT WRITTEN CONSENT OF C & A SURVEYORS NSW PTY LTD. THIS PLAN HAS BEEN PREPARED FOR THE SOLE USE OF THE INSTRUCTING PARTY

C & A SURVEYORS NSW P/L Ph: 9630 9299 Fax: 9638 1199 30 GROSE STREET, PARRAMATTA NSW 2151 info@candasurveyors.com.au www.candasurveyors.com.au

TOP OF WINDOW

DETAIL AND IDENTIFICATION SURVEY, FLOOR PLANS, ELEVATIONS & 3D MODEL OF LOT 3 ON DP547558 AT 8-24 KIPPAX STREET SURRY HILLS

INSTRUCTING PARTY: 05/06/2023		
Revision No.	Description	Date
01	DETAIL/IDENT SURVEY, FLOOR PLANS, ELEVATIONS & 3D MODEL	09/05/2023
02		
03		
04		

1. RESERVATIONS AND CONDITIONS IN THE CROWN GRANT(S) 2. LAND EXCLUDES THE ROAD(S) SHOWN IN DP 553194 3. PREMISES KNOWN AS 8 - 24 KIPPAX STREET, SURRY HILLS 4. I32839 LEASE TO SYDNEY ELECTRICITY OF PART BEING SUBSTATION NO.3164 TOGETHER WITH RIGHT OF WAY SHOWN IN PLAN WITH M695704. EXPIRES 31.8.2041 AK971351 LEASE OF LEASE I32839 TO BLUE ASSET PARTNER PTY LTD, ERIC ALPHA ASSET CORPORATION 1 PTY LTD, ERIC ALPHA ASSET CORPORATION 2 PTY LTD, ERIC ALPHA ASSET CORPORATION 3 PTY LTD & ERIC ALPHA ASSET CORPORATION 4 PTY LTD EXPIRES: SEE DEALING. CLAUSE 2.3 (b) (ii). AK971352 LEASE OF LEASE AK971351 TO BLUE OP PARTNER PTY

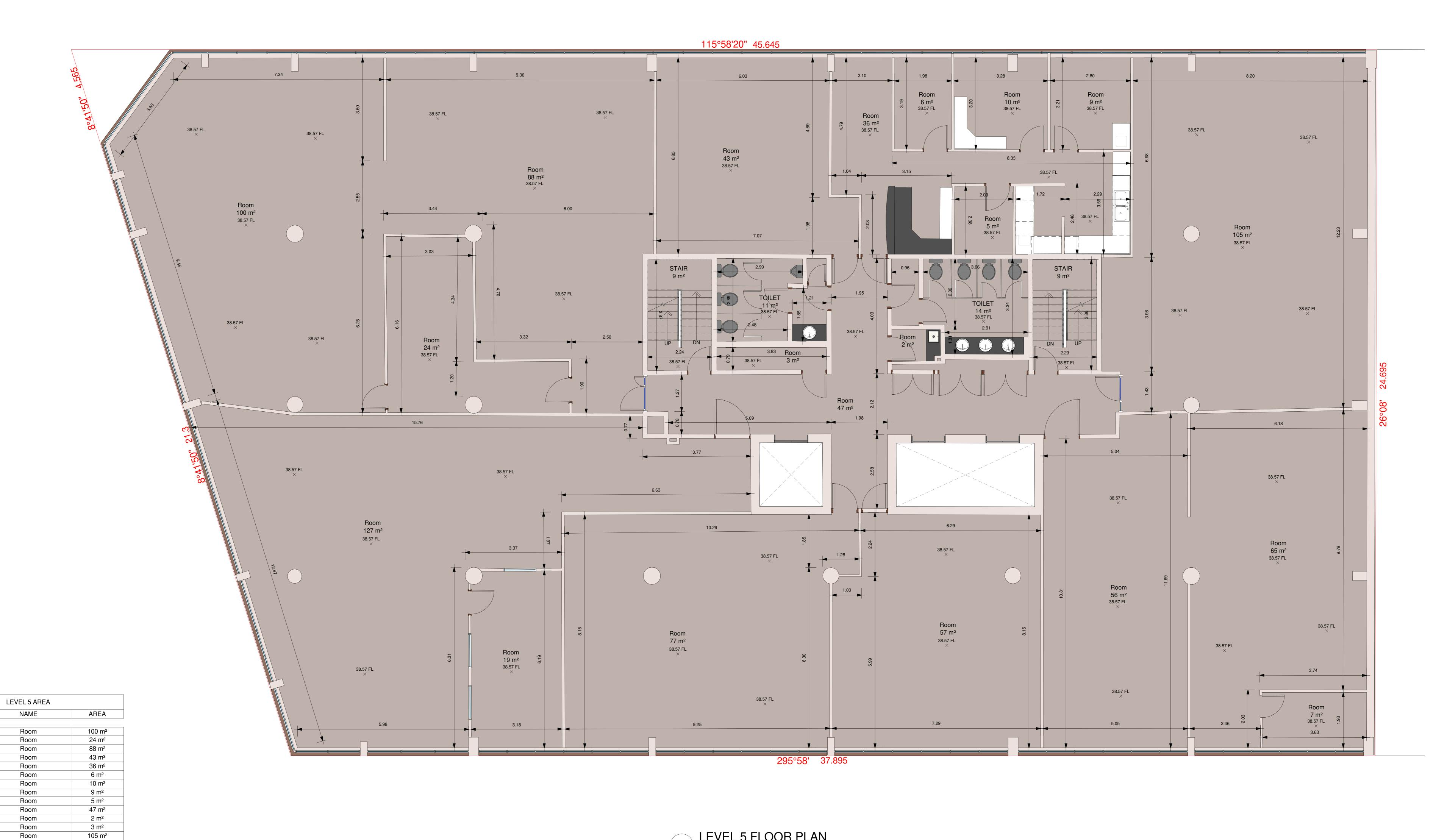
SECOND SCHEDULE (4 NOTIFICATIONS) AS SEARCHED ON 24/04/2023

LTD, ERIC ALPHA OPERATOR CORPORATION 1 PTY LTD, ERIC ALPHA OPERATOR CORPORATION 2 PTY LTD, ERIC ALPHA OPERATOR CORPORATION 3 PTY LTD & ERIC ALPHA OPERATOR CORPORATION 4 PTY LTD EXPIRES: SEE DEALING. CLAUSE 12.1 AK971502 MORTGAGE OF LEASE AK971351 TO ANZ FIDUCIARY SERVICES PTY LTD AK971571 CHANGE OF NAME AFFECTING LEASE I32839 LESSEE NOW

ALPHA DISTRIBUTION MINISTERIAL HOLDING CORPORATION

A) SERVICES SHOWN HAVE BEEN DERIVED FROM VISUAL EVIDENCE APPARENT AT THE TIME OF SURVEY. SERVICES MAY EXIST WHICH ARE NOT SHOWN. THE RELEVANT SERVICE AUTHORITY SHOULD BE CONTACTED TO VERIFY THE EXISTENCE AND POSITION OF SERVICES PRIOR TO THE COMMENCEMENT OF ANY CONSTRUCTION OR EXCAVATION. B) DIAMETER, HEIGHT & SPREAD OF TREES ARE APPROXIMATE ONLY. C) LEVELS SHOWN ARE OF AUSTRALIAN HEIGHT DATUM. ORIGIN OF LEVELS: PM53243 RL 18.302 (AHD), CLASS LC D) USE STATED DIMENSIONS. DO NOT SCALE. E) THESE NOTES FORM PART OF THIS PLAN AND CANNOT BE REMOVED. F) NO COVENANTS AND/OR RESTRICTIONS HAVE BEEN INVESTIGATED

BY C & A SURVEYORS PTY LTD. AHD SURVEYED BY: TS DATUM: SURVEY DATE: 26/04/2023 DRAWN BY: DATE DRAWN: 29/04/2023 | SCALE: @A0 24874-23 | SHEET: 16 OF 34



LEVEL 5 FLOOR PLAN

VEHICLE CROSSING NOTE: THIS SURVEY WAS COMPLETED USING LASER SCANNING TECHNOLOGY AND CONVENTIONAL SURVEY EQUIPMENT. THE DATA WAS ACCURATE AT TIME OF SURVEY

WS WT THIS PLAN AND THE INFORMATION CONTAINED HEREIN REMAINS THE PROPERTY OF C & A SURVEYORS NSW PTY LTD. IT MUST NOT BE COPIED IN WHOLE OR PART, AND IS NOT TO BE USED FOR ANY PURPOSE OTHER THAN FOR THAT WHICH IT HAS BEEN PREPARED, WITHOUT WRITTEN

CONSENT OF C & A SURVEYORS NSW PTY LTD. THIS PLAN

HAS BEEN PREPARED FOR THE SOLE USE OF THE

Room

Room

Room

Room

Room

Room

Room

Room

Room

STAIR

TOILET

**TOILET** 

AUSTRALIAN HEIGHT DATUM PAV

DIAMETER/HEIGHT/SPREAD SC

TEL

TK

WM

 $7 \text{ m}^2$ 

57 m<sup>2</sup>

 $77 \text{ m}^2$ 

127 m<sup>2</sup>

19 m<sup>2</sup>

56 m<sup>2</sup>

 $9 \text{ m}^2$ 

 $9 \text{ m}^2$ 

11 m<sup>2</sup>

14 m<sup>2</sup>

**PAVERS** 

STAIRS

**POWER POLE** 

ROOF RIDGE

STOP VALVE

TELSTRA PIT

TOP OF KERB

TOP OF WALL

SERVICE VALVE

WATER METER

TOP OF WINDOW

WINDOW SILL

REDUCED LEVEL

SERVICE COVER

LEVEL 5

LEVEL 5

LEVEL 5

LEVEL 5

LEVEL 5

LEVEL 5

LEVEL 5

LEVEL 5

LEVEL 5

LEVEL 5

LEVEL 5

LEVEL 5

LEGEND:

AHD AWN

CONC

D/H/S

HYD

INSTRUCTING PARTY

**AWNING** 

DOOR

BENCH MARK

CONCRETE SURFACE

EDGE OF CONCRETE

NATURAL SURFACE

EAVE & GUTTER

FLOOR LEVEL

INVERT LEVEL

LAMP POLE

GARDEN

HYDRANT

CONCRETE

C & A SURVEYORS NSW P/L Ph: 9630 9299 Fax: 9638 1199 30 GROSE STREET, PARRAMATTA NSW 2151 info@candasurveyors.com.au www.candasurveyors.com.au

TO A TOLERANCE OF ±5MM

DETAIL AND IDENTIFICATION SURVEY, FLOOR PLANS, ELEVATIONS & 3D MODEL OF LOT 3 ON DP547558 AT 8-24 KIPPAX STREET SURRY HILLS

INSTRUCTING PARTY: 05/06/2023		
Revision No.	Description	Date
01	DETAIL/IDENT SURVEY, FLOOR PLANS, ELEVATIONS & 3D MODEL	09/05/2023
02		
03		
0.4		

1. RESERVATIONS AND CONDITIONS IN THE CROWN GRANT(S) 2. LAND EXCLUDES THE ROAD(S) SHOWN IN DP 553194 3. PREMISES KNOWN AS 8 - 24 KIPPAX STREET, SURRY HILLS 4. I32839 LEASE TO SYDNEY ELECTRICITY OF PART BEING SUBSTATION NO.3164 TOGETHER WITH RIGHT OF WAY SHOWN IN PLAN WITH M695704. EXPIRES 31.8.2041 AK971351 LEASE OF LEASE I32839 TO BLUE ASSET PARTNER PTY LTD, ERIC ALPHA ASSET CORPORATION 1 PTY LTD, ERIC ALPHA ASSET CORPORATION 2 PTY LTD, ERIC ALPHA ASSET CORPORATION 3 PTY LTD & ERIC ALPHA ASSET CORPORATION 4 PTY LTD EXPIRES: SEE DEALING. CLAUSE 2.3 (b) (ii). AK971352 LEASE OF LEASE AK971351 TO BLUE OP PARTNER PTY LTD, ERIC ALPHA OPERATOR CORPORATION 1 PTY LTD, ERIC ALPHA OPERATOR CORPORATION 2 PTY LTD, ERIC ALPHA OPERATOR CORPORATION 3 PTY LTD & ERIC ALPHA OPERATOR CORPORATION 4

SECOND SCHEDULE (4 NOTIFICATIONS) AS SEARCHED ON 24/04/2023

PTY LTD EXPIRES: SEE DEALING. CLAUSE 12.1 AK971502 MORTGAGE OF LEASE AK971351 TO ANZ FIDUCIARY SERVICES PTY LTD AK971571 CHANGE OF NAME AFFECTING LEASE I32839 LESSEE NOW ALPHA DISTRIBUTION MINISTERIAL HOLDING CORPORATION

A) SERVICES SHOWN HAVE BEEN DERIVED FROM VISUAL EVIDENCE APPARENT AT THE TIME OF SURVEY. SERVICES MAY EXIST WHICH ARE NOT SHOWN. THE RELEVANT SERVICE AUTHORITY SHOULD BE CONTACTED TO VERIFY THE EXISTENCE AND POSITION OF SERVICES PRIOR TO THE COMMENCEMENT OF ANY CONSTRUCTION OR EXCAVATION. B) DIAMETER, HEIGHT & SPREAD OF TREES ARE APPROXIMATE ONLY. C) LEVELS SHOWN ARE OF AUSTRALIAN HEIGHT DATUM. ORIGIN OF LEVELS: PM53243 RL 18.302 (AHD), CLASS LC D) USE STATED DIMENSIONS. DO NOT SCALE. E) THESE NOTES FORM PART OF THIS PLAN AND CANNOT BE REMOVED.

BY C & A SURVEYORS PTY LTD. AHD | SURVEYED BY: TS DATUM: ||SURVEY DATE: 26/04/2023 || DRAWN BY: DATE DRAWN: 29/04/2023 | SCALE: 1:50@A0 24874-23 | SHEET:

F) NO COVENANTS AND/OR RESTRICTIONS HAVE BEEN INVESTIGATED



AUSTRALIAN HEIGHT DATUM PAV **PAVERS** AHD AWN BM POWER POLE AWNING REDUCED LEVEL **BENCH MARK** ROOF RIDGE CONC CONCRETE STAIRS CONCRETE SURFACE D/H/S DIAMETER/HEIGHT/SPREAD SC SERVICE COVER DOOR STOP VALVE **EDGE OF CONCRETE** TEL TELSTRA PIT **EAVE & GUTTER** TOP OF KERB ΤK FLOOR LEVEL TOP OF WALL GDN HYD GARDEN SERVICE VALVE HYDRANT VEHICLE CROSSING INVERT LEVEL WM WATER METER LAMP POLE WS WT WINDOW SILL NATURAL SURFACE TOP OF WINDOW

**NOTE:** THIS SURVEY WAS COMPLETED USING LASER SCANNING TECHNOLOGY AND CONVENTIONAL SURVEY EQUIPMENT. THE DATA WAS ACCURATE AT TIME OF SURVEY TO A TOLERANCE OF ±5MM

THIS PLAN AND THE INFORMATION CONTAINED HEREIN REMAINS THE PROPERTY OF C & A SURVEYORS NSW PTY LTD. IT MUST NOT BE COPIED IN WHOLE OR PART, AND IS NOT TO BE USED FOR ANY PURPOSE OTHER THAN FOR THAT WHICH IT HAS BEEN PREPARED, WITHOUT WRITTEN CONSENT OF C & A SURVEYORS NSW PTY LTD. THIS PLAN HAS BEEN PREPARED FOR THE SOLE USE OF THE

INSTRUCTING PARTY

C & A SURVEYORS NSW P/L
Ph: 9630 9299 Fax: 9638 1199
30 GROSE STREET,
PARRAMATTA NSW 2151
info@candasurveyors.com.au
www.candasurveyors.com.au

DETAIL AND IDENTIFICATION SURVEY, FLOOR PLANS, ELEVATIONS & 3D MODEL OF LOT 3 ON DP547558 AT 8-24 KIPPAX STREET SURRY HILLS

INSTRUCTING PARTY: 05/06/2023		
Revision No.	Description	Date
)1	DETAIL/IDENT SURVEY, FLOOR PLANS, ELEVATIONS & 3D MODEL	09/05/2023
)2		
)3		
14		

 RESERVATIONS AND CONDITIONS IN THE CROWN GRANT(S)
 LAND EXCLUDES THE ROAD(S) SHOWN IN DP 553194
 PREMISES KNOWN AS 8 - 24 KIPPAX STREET, SURRY HILLS
 I32839 LEASE TO SYDNEY ELECTRICITY OF PART BEING SUBSTATION NO.3164 TOGETHER WITH RIGHT OF WAY SHOWN IN PLAN WITH M695704. EXPIRES 31.8.2041 AK971351 LEASE OF LEASE I32839 TO BLUE ASSET PARTNER PTY LTD, ERIC ALPHA ASSET CORPORATION 1 PTY LTD, ERIC ALPHA ASSET CORPORATION 2 PTY LTD, ERIC ALPHA ASSET CORPORATION 3 PTY LTD & ERIC ALPHA ASSET CORPORATION 4 PTY LTD EXPIRES: SEE DEALING. CLAUSE 2.3 (b) (ii). AK971352 LEASE OF LEASE AK971351 TO BLUE OP PARTNER PTY

LTD, ERIC ALPHA OPERATOR CORPORATION 1 PTY LTD, ERIC ALPHA OPERATOR CORPORATION 2 PTY LTD, ERIC ALPHA OPERATOR CORPORATION 3 PTY LTD & ERIC ALPHA OPERATOR CORPORATION 4 PTY LTD EXPIRES: SEE DEALING. CLAUSE 12.1 AK971502 MORTGAGE OF LEASE AK971351 TO ANZ FIDUCIARY SERVICES PTY LTD

AK971571 CHANGE OF NAME AFFECTING LEASE 132839 LESSEE NOW

AK971571 CHANGE OF NAME AFFECTING LEASE 132839 LESSEE NOW ALPHA DISTRIBUTION MINISTERIAL HOLDING CORPORATION

NOTES:

A) SERVICES SHOWN HAVE BEEN DERIVED FROM VISUAL EVIDENCE APPARENT AT THE TIME OF SURVEY. SERVICES MAY EXIST WHICH ARE NOT SHOWN. THE RELEVANT SERVICE AUTHORITY SHOULD BE CONTACTED TO VERIFY THE EXISTENCE AND POSITION OF SERVICES PRIOR TO THE COMMENCEMENT OF ANY CONSTRUCTION OR EXCAVATION.

B) DIAMETER, HEIGHT & SPREAD OF TREES ARE APPROXIMATE ONLY.

C) LEVELS SHOWN ARE OF AUSTRALIAN HEIGHT DATUM.

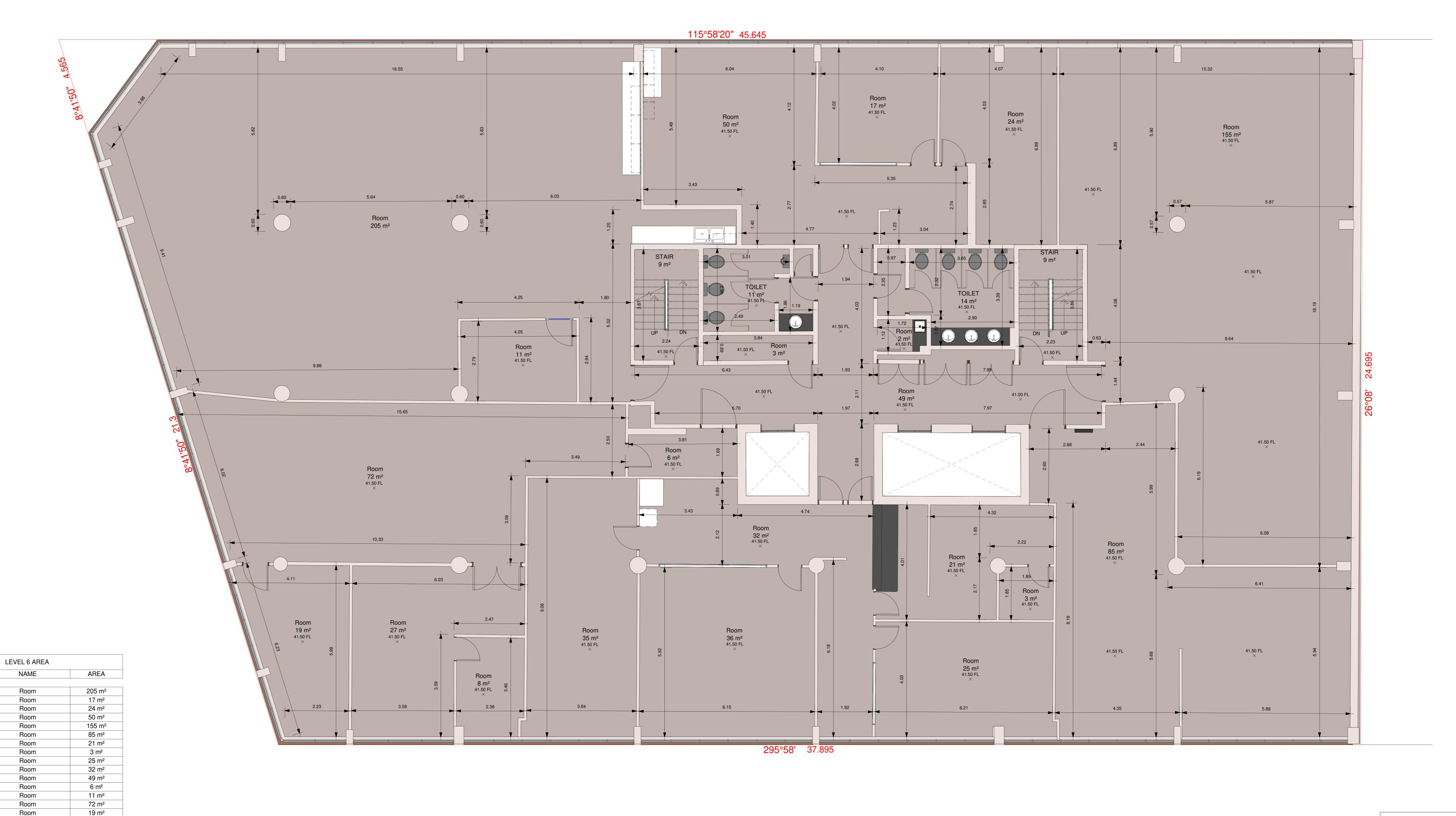
ORIGIN OF LEVELS: PM53243 RL 18.302 (AHD), CLASS LC

D) USE STATED DIMENSIONS. DO NOT SCALE.

E) THESE NOTES FORM PART OF THIS PLAN AND CANNOT BE REMOVED.

F) NO COVENANTS AND/OR RESTRICTIONS HAVE BEEN INVESTIGATED

DATUM: AHD SURVEYOR BY: TS
SURVEY DATE: 26/04/2023 DRAWN BY: DT
DATE DRAWN: 29/04/2023 SCALE: @A0
REFERENCE: 24874-23 SHEET: 18 OF 34



1 LEVEL 6 FLOOR PLAN
1:50

SERVICE VALVE VEHICLE CROSSING WATER METER NOTE: THIS SURVEY WAS COMPLETED USING LASER SCANNING TECHNOLOGY AND CONVENTIONAL SURVEY EQUIPMENT. THE DATA WAS ACCURATE AT TIME OF SURVEY TOP OF WINDOW

THIS PLAN AND THE INFORMATION CONTAINED HEREIN REMAINS THE PROPERTY OF C & A SURVEYORS NSW PTY LTD. IT MUST NOT BE COPIED IN WHOLE OR PART, AND IS NOT TO BE USED FOR ANY PURPOSE OTHER THAN FOR THAT WHICH IT HAS BEEN PREPARED, WITHOUT WRITTEN CONSENT OF C & A SURVEYORS NSW PTY LTD. THIS PLAN HAS BEEN PREPARED FOR THE SOLE USE OF THE INSTRUCTING PARTY

Room

Room

Room

Room

Room

Room

STAIR

STAIR

**TOILET** 

TOILET

AUSTRALIAN HEIGHT DATUM PAV

DIAMETER/HEIGHT/SPREAD SC

TEL

TK

WM

WS WT

27 m<sup>2</sup>

 $8 \text{ m}^2$ 

35 m<sup>2</sup>

36 m<sup>2</sup>

 $3 \text{ m}^2$ 

2 m<sup>2</sup>

9 m²

9 m²

14 m²

11 m<sup>2</sup>

**PAVERS** 

STAIRS

**POWER POLE** 

ROOF RIDGE

STOP VALVE

TELSTRA PIT

TOP OF KERB

TOP OF WALL

WINDOW SILL

REDUCED LEVEL

SERVICE COVER

LEVEL 6 LEVEL 6 LEVEL 6

LEVEL 6 LEVEL 6 LEVEL 6 LEVEL 6

LEVEL 6

LEVEL 6
LEVEL 6
LEVEL 6
LEVEL 6
LEVEL 6
LEVEL 6

LEVEL 6

LEVEL 6

LEVEL 6

LEVEL 6

LEVEL 6

LEVEL 6

LEVEL 6

LEVEL 6

LEVEL 6

LEVEL 6

LEVEL 6

LEGEND:

AHD AWN

CONC

D/H/S

HYD

AWNING

DOOR

BENCH MARK

CONCRETE SURFACE

EDGE OF CONCRETE

NATURAL SURFACE

EAVE & GUTTER

FLOOR LEVEL

INVERT LEVEL

LAMP POLE

GARDEN

HYDRANT

CONCRETE

C & A SURVEYORS NSW P/L Ph: 9630 9299 Fax: 9638 1199 30 GROSE STREET, PARRAMATTA NSW 2151 info@candasurveyors.com.au www.candasurveyors.com.au

TO A TOLERANCE OF ±5MM

DETAIL AND IDENTIFICATION SURVEY, FLOOR PLANS, ELEVATIONS & 3D MODEL OF LOT 3 ON DP547558 AT 8-24 KIPPAX STREET SURRY HILLS

INSTRUCTING PARTY: 05/06/2023		
Revision No.	Description	Date
01	DETAIL/IDENT SURVEY, FLOOR PLANS, ELEVATIONS & 3D MODEL	09/05/2023
02		
03		
04		

SECOND SCHEDULE (4 NOTIFICATIONS) AS SEARCHED ON 24/04/2023 1. RESERVATIONS AND CONDITIONS IN THE CROWN GRANT(S) 2. LAND EXCLUDES THE ROAD(S) SHOWN IN DP 553194 3. PREMISES KNOWN AS 8 - 24 KIPPAX STREET, SURRY HILLS 4. I32839 LEASE TO SYDNEY ELECTRICITY OF PART BEING SUBSTATION NO.3164 TOGETHER WITH RIGHT OF WAY SHOWN IN PLAN WITH M695704. EXPIRES 31.8.2041 AK971351 LEASE OF LEASE I32839 TO BLUE ASSET PARTNER PTY LTD, ERIC ALPHA ASSET CORPORATION 1 PTY LTD, ERIC ALPHA ASSET CORPORATION 2 PTY LTD, ERIC ALPHA ASSET CORPORATION 3 PTY LTD & ERIC ALPHA ASSET CORPORATION 4 PTY LTD EXPIRES: SEE DEALING. CLAUSE 2.3 (b) (ii). AK971352 LEASE OF LEASE AK971351 TO BLUE OP PARTNER PTY LTD, ERIC ALPHA OPERATOR CORPORATION 1 PTY LTD, ERIC ALPHA OPERATOR CORPORATION 2 PTY LTD, ERIC ALPHA OPERATOR CORPORATION 3 PTY LTD & ERIC ALPHA OPERATOR CORPORATION 4 PTY LTD EXPIRES: SEE DEALING. CLAUSE 12.1 AK971502 MORTGAGE OF LEASE AK971351 TO ANZ FIDUCIARY

SERVICES PTY LTD AK971571 CHANGE OF NAME AFFECTING LEASE I32839 LESSEE NOW ALPHA DISTRIBUTION MINISTERIAL HOLDING CORPORATION

A) SERVICES SHOWN HAVE BEEN DERIVED FROM VISUAL EVIDENCE APPARENT AT THE TIME OF SURVEY. SERVICES MAY EXIST WHICH ARE NOT SHOWN. THE RELEVANT SERVICE AUTHORITY SHOULD BE CONTACTED TO VERIFY THE EXISTENCE AND POSITION OF SERVICES PRIOR TO THE COMMENCEMENT OF ANY CONSTRUCTION OR EXCAVATION. B) DIAMETER, HEIGHT & SPREAD OF TREES ARE APPROXIMATE ONLY. C) LEVELS SHOWN ARE OF AUSTRALIAN HEIGHT DATUM. ORIGIN OF LEVELS: PM53243 RL 18.302 (AHD), CLASS LC D) USE STATED DIMENSIONS. DO NOT SCALE. E) THESE NOTES FORM PART OF THIS PLAN AND CANNOT BE REMOVED. F) NO COVENANTS AND/OR RESTRICTIONS HAVE BEEN INVESTIGATED

BY C & A SURVEYORS PTY LTD. AHD | SURVEYED BY: TS DATUM: SURVEY DATE: 26/04/2023 DRAWN BY: DATE DRAWN: 29/04/2023 | SCALE: 1:50@A0 24874-23 | SHEET:



LEVEL 6 3D FLOOR PLAN VIEW

AUSTRALIAN HEIGHT DATUM PAV **PAVERS** AHD AWN BM POWER POLE AWNING REDUCED LEVEL BENCH MARK ROOF RIDGE CONC CONCRETE STAIRS CONCRETE SURFACE D/H/S DIAMETER/HEIGHT/SPREAD SC SERVICE COVER DOOR STOP VALVE EDGE OF CONCRETE TEL TELSTRA PIT **EAVE & GUTTER** TOP OF KERB ΤK FLOOR LEVEL TOP OF WALL GARDEN SERVICE VALVE HYD HYDRANT VEHICLE CROSSING INVERT LEVEL WATER METER WM LAMP POLE WS WT WINDOW SILL

NOTE: THIS SURVEY WAS COMPLETED USING LASER SCANNING TECHNOLOGY AND CONVENTIONAL SURVEY EQUIPMENT. THE DATA WAS ACCURATE AT TIME OF SURVEY TO A TOLERANCE OF ±5MM

THIS PLAN AND THE INFORMATION CONTAINED HEREIN REMAINS THE PROPERTY OF C & A SURVEYORS NSW PTY LTD. IT MUST NOT BE COPIED IN WHOLE OR PART, AND IS NOT TO BE USED FOR ANY PURPOSE OTHER THAN FOR THAT WHICH IT HAS BEEN PREPARED, WITHOUT WRITTEN CONSENT OF C & A SURVEYORS NSW PTY LTD. THIS PLAN HAS BEEN PREPARED FOR THE SOLE USE OF THE INSTRUCTING PARTY

NATURAL SURFACE

C & A SURVEYORS NSW P/L Ph: 9630 9299 Fax: 9638 1199 30 GROSE STREET, PARRAMATTA NSW 2151 info@candasurveyors.com.au www.candasurveyors.com.au

TOP OF WINDOW

DETAIL AND IDENTIFICATION SURVEY, FLOOR PLANS, ELEVATIONS & 3D MODEL OF LOT 3 ON DP547558 AT 8-24 KIPPAX STREET SURRY HILLS

INSTRUCTING PARTY: 05/06/2023		
Revision No.	Description	Date
01	DETAIL/IDENT SURVEY, FLOOR PLANS, ELEVATIONS & 3D MODEL	09/05/2023
02		
03		
0.4		

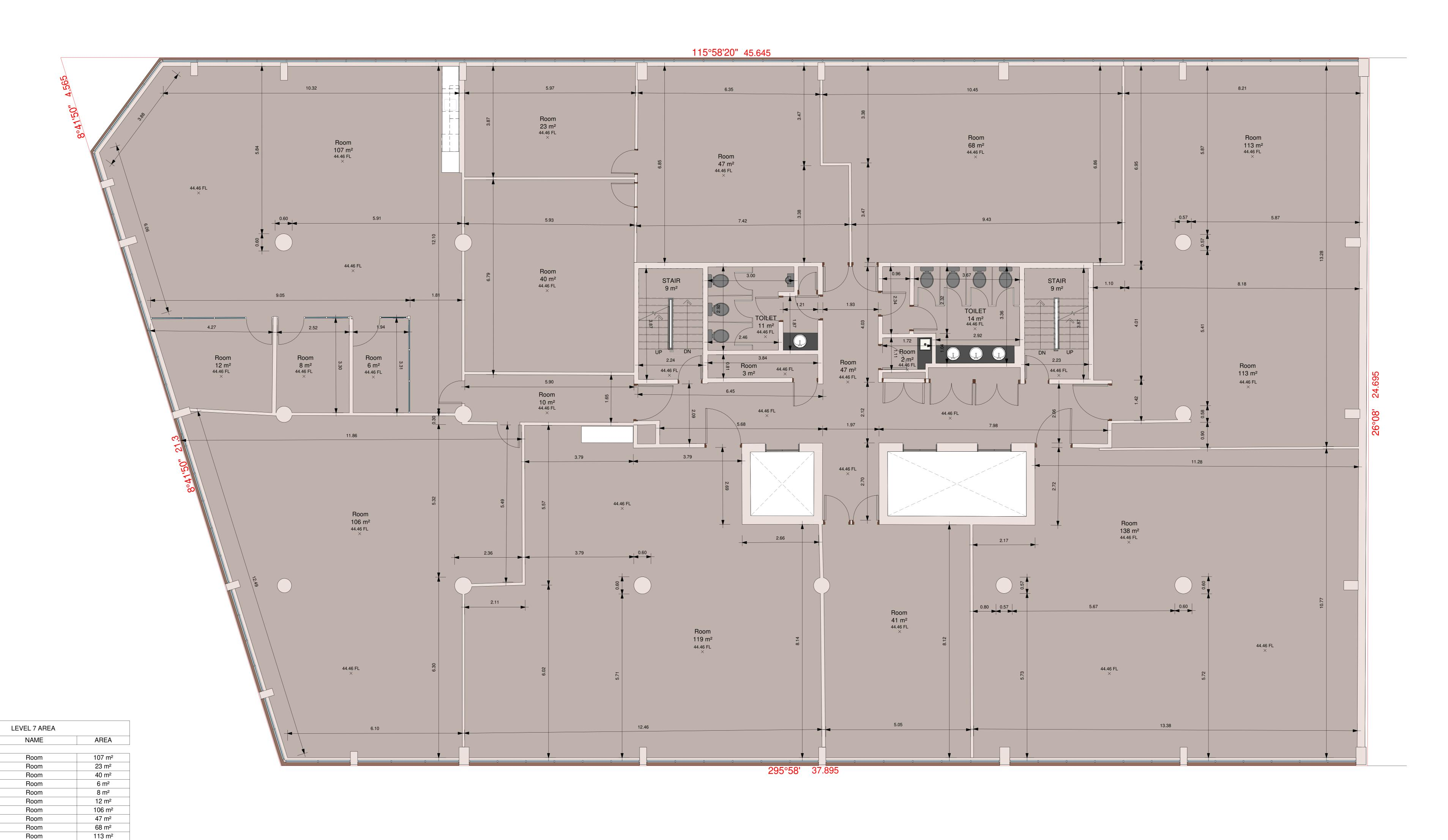
SECOND SCHEDULE (4 NOTIFICATIONS) AS SEARCHED ON 24/04/2023 1. RESERVATIONS AND CONDITIONS IN THE CROWN GRANT(S) 2. LAND EXCLUDES THE ROAD(S) SHOWN IN DP 553194 3. PREMISES KNOWN AS 8 - 24 KIPPAX STREET, SURRY HILLS 4. I32839 LEASE TO SYDNEY ELECTRICITY OF PART BEING SUBSTATION NO.3164 TOGETHER WITH RIGHT OF WAY SHOWN IN PLAN WITH M695704. EXPIRES 31.8.2041 AK971351 LEASE OF LEASE I32839 TO BLUE ASSET PARTNER PTY LTD, ERIC ALPHA ASSET CORPORATION 1 PTY LTD, ERIC ALPHA ASSET CORPORATION 2 PTY LTD, ERIC ALPHA ASSET CORPORATION 3 PTY LTD & ERIC ALPHA ASSET CORPORATION 4 PTY LTD EXPIRES: SEE DEALING. CLAUSE 2.3 (b) (ii). AK971352 LEASE OF LEASE AK971351 TO BLUE OP PARTNER PTY LTD, ERIC ALPHA OPERATOR CORPORATION 1 PTY LTD, ERIC ALPHA

PTY LTD EXPIRES: SEE DEALING. CLAUSE 12.1 AK971502 MORTGAGE OF LEASE AK971351 TO ANZ FIDUCIARY SERVICES PTY LTD AK971571 CHANGE OF NAME AFFECTING LEASE I32839 LESSEE NOW ALPHA DISTRIBUTION MINISTERIAL HOLDING CORPORATION

OPERATOR CORPORATION 2 PTY LTD, ERIC ALPHA OPERATOR CORPORATION 3 PTY LTD & ERIC ALPHA OPERATOR CORPORATION 4

A) SERVICES SHOWN HAVE BEEN DERIVED FROM VISUAL EVIDENCE APPARENT AT THE TIME OF SURVEY. SERVICES MAY EXIST WHICH ARE NOT SHOWN. THE RELEVANT SERVICE AUTHORITY SHOULD BE CONTACTED TO VERIFY THE EXISTENCE AND POSITION OF SERVICES PRIOR TO THE COMMENCEMENT OF ANY CONSTRUCTION OR EXCAVATION. B) DIAMETER, HEIGHT & SPREAD OF TREES ARE APPROXIMATE ONLY. C) LEVELS SHOWN ARE OF AUSTRALIAN HEIGHT DATUM. ORIGIN OF LEVELS: PM53243 RL 18.302 (AHD), CLASS LC D) USE STATED DIMENSIONS. DO NOT SCALE. E) THESE NOTES FORM PART OF THIS PLAN AND CANNOT BE REMOVED. F) NO COVENANTS AND/OR RESTRICTIONS HAVE BEEN INVESTIGATED

BY C & A SURVEYORS PTY LTD. AHD | SURVEYED BY: TS DATUM: SURVEY DATE: 26/04/2023 DRAWN BY: DATE DRAWN: 29/04/2023 | SCALE: @A0 24874-23 | SHEET: 20 OF 34



1 LEVEL 7 FLOOR PLAN 1:50

NOTE: THIS SURVEY WAS COMPLETED USING LASER SCANNING TECHNOLOGY AND CONVENTIONAL SURVEY EQUIPMENT. THE DATA WAS ACCURATE AT TIME OF SURVEY

THIS PLAN AND THE INFORMATION CONTAINED HEREIN REMAINS THE PROPERTY OF C & A SURVEYORS NSW PTY LTD. IT MUST NOT BE COPIED IN WHOLE OR PART, AND IS NOT TO BE USED FOR ANY PURPOSE OTHER THAN FOR THAT WHICH IT HAS BEEN PREPARED, WITHOUT WRITTEN CONSENT OF C & A SURVEYORS NSW PTY LTD. THIS PLAN HAS BEEN PREPARED FOR THE SOLE USE OF THE INSTRUCTING PARTY

Room

Room

Room

Room

STAIR

**TOILET** 

TOILET

AUSTRALIAN HEIGHT DATUM PAV

DIAMETER/HEIGHT/SPREAD SC

TEL

TK

WM

WS WT 138 m<sup>2</sup>

41 m<sup>2</sup>

119 m<sup>2</sup>

10 m<sup>2</sup>

47 m<sup>2</sup>

 $2 \text{ m}^2$ 

 $3 \text{ m}^2$ 

9 m<sup>2</sup>

9 m²

11 m<sup>2</sup>

14 m<sup>2</sup>

**PAVERS** 

STAIRS

**POWER POLE** 

ROOF RIDGE

STOP VALVE

TELSTRA PIT

TOP OF KERB

TOP OF WALL

SERVICE VALVE

WATER METER

TOP OF WINDOW

WINDOW SILL

VEHICLE CROSSING

REDUCED LEVEL

SERVICE COVER

LEVEL 7 LEVEL 7

LEVEL 7

LEVEL 7

LEVEL 7

LEVEL 7

LEVEL 7

LEVEL 7

LEVEL 7

LEVEL 7

LEVEL 7

LEVEL 7

LEVEL 7

LEGEND:

AHD AWN

CONC

D/H/S

HYD

AWNING

DOOR

BENCH MARK

CONCRETE SURFACE

EDGE OF CONCRETE

NATURAL SURFACE

EAVE & GUTTER

FLOOR LEVEL

INVERT LEVEL

LAMP POLE

GARDEN

HYDRANT

CONCRETE

C & A SURVEYORS NSW P/L
Ph: 9630 9299 Fax: 9638 1199
30 GROSE STREET,
PARRAMATTA NSW 2151
info@candasurveyors.com.au
www.candasurveyors.com.au

TO A TOLERANCE OF ±5MM

DETAIL AND IDENTIFICATION SURVEY, FLOOR PLANS, ELEVATIONS & 3D MODEL OF LOT 3 ON DP547558 AT 8-24 KIPPAX STREET SURRY HILLS 1. RESERVATIONS AND CONDITIONS IN THE CROWN GRANT(S) 2. LAND EXCLUDES THE ROAD(S) SHOWN IN DP 553194 3. PREMISES KNOWN AS 8 - 24 KIPPAX STREET, SURRY HILLS 4. I32839 LEASE TO SYDNEY ELECTRICITY OF PART BEING SUBSTATION NO.3164 TOGETHER WITH RIGHT OF WAY SHOWN IN PLAN WITH M695704. EXPIRES 31.8.2041 AK971351 LEASE OF LEASE I32839 TO BLUE ASSET PARTNER PTY LTD, ERIC ALPHA ASSET CORPORATION 1 PTY LTD, ERIC ALPHA ASSET CORPORATION 2 PTY LTD, ERIC ALPHA ASSET CORPORATION 3 PTY LTD & ERIC ALPHA ASSET CORPORATION 4 PTY LTD EXPIRES: SEE DEALING. CLAUSE 2.3 (b) (ii). AK971352 LEASE OF LEASE AK971351 TO BLUE OP PARTNER PTY LTD, ERIC ALPHA OPERATOR CORPORATION 1 PTY LTD, ERIC ALPHA OPERATOR CORPORATION 2 PTY LTD, ERIC ALPHA OPERATOR CORPORATION 3 PTY LTD & ERIC ALPHA OPERATOR CORPORATION 4 PTY LTD EXPIRES: SEE DEALING. CLAUSE 12.1

SECOND SCHEDULE (4 NOTIFICATIONS) AS SEARCHED ON 24/04/2023

AK971502 MORTGAGE OF LEASE AK971351 TO ANZ FIDUCIARY SERVICES PTY LTD AK971571 CHANGE OF NAME AFFECTING LEASE I32839 LESSEE NOW ALPHA DISTRIBUTION MINISTERIAL HOLDING CORPORATION

NOTES:

A) SERVICES SHOWN HAVE BEEN DERIVED FROM VISUAL EVIDENCE APPARENT AT THE TIME OF SURVEY. SERVICES MAY EXIST WHICH ARE NOT SHOWN. THE RELEVANT SERVICE AUTHORITY SHOULD BE CONTACTED TO VERIFY THE EXISTENCE AND POSITION OF SERVICES PRIOR TO THE COMMENCEMENT OF ANY CONSTRUCTION OR EXCAVATION.

B) DIAMETER, HEIGHT & SPREAD OF TREES ARE APPROXIMATE ONLY.

C) LEVELS SHOWN ARE OF AUSTRALIAN HEIGHT DATUM.

ORIGIN OF LEVELS: PM53243 RL 18.302 (AHD), CLASS LC

D) USE STATED DIMENSIONS. DO NOT SCALE.

E) THESE NOTES FORM PART OF THIS PLAN AND CANNOT BE REMOVED.

F) NO COVENANTS AND/OR RESTRICTIONS HAVE BEEN INVESTIGATED

DATUM: AHD SURVEYED BY: TS
SURVEY DATE: 26/04/2023 DRAWN BY: DT
DATE DRAWN: 29/04/2023 SCALE: 1:50@A0
REFERENCE: 24874-23 SHEET: 21 OF 34



AUSTRALIAN HEIGHT DATUM PAV **PAVERS** AHD AWN BM POWER POLE AWNING REDUCED LEVEL **BENCH MARK** ROOF RIDGE CONC CONCRETE STAIRS CONCRETE SURFACE D/H/S DIAMETER/HEIGHT/SPREAD SC SERVICE COVER DOOR STOP VALVE **EDGE OF CONCRETE** TEL TELSTRA PIT **EAVE & GUTTER** TOP OF KERB ΤK FLOOR LEVEL TOP OF WALL GDN HYD GARDEN SERVICE VALVE HYDRANT VEHICLE CROSSING INVERT LEVEL WM WATER METER LAMP POLE WS WT WINDOW SILL NATURAL SURFACE

NOTE: THIS SURVEY WAS COMPLETED USING LASER SCANNING TECHNOLOGY AND CONVENTIONAL SURVEY EQUIPMENT. THE DATA WAS ACCURATE AT TIME OF SURVEY TO A TOLERANCE OF ±5MM

THIS PLAN AND THE INFORMATION CONTAINED HEREIN REMAINS THE PROPERTY OF C & A SURVEYORS NSW PTY LTD. IT MUST NOT BE COPIED IN WHOLE OR PART, AND IS NOT TO BE USED FOR ANY PURPOSE OTHER THAN FOR THAT WHICH IT HAS BEEN PREPARED, WITHOUT WRITTEN CONSENT OF C & A SURVEYORS NSW PTY LTD. THIS PLAN HAS BEEN PREPARED FOR THE SOLE USE OF THE INSTRUCTING PARTY

C & A SURVEYORS NSW P/L Ph: 9630 9299 Fax: 9638 1199 30 GROSE STREET, PARRAMATTA NSW 2151 info@candasurveyors.com.au www.candasurveyors.com.au

TOP OF WINDOW

DETAIL AND IDENTIFICATION SURVEY, FLOOR PLANS, ELEVATIONS & 3D MODEL OF LOT 3 ON DP547558 AT 8-24 KIPPAX STREET SURRY HILLS

INSTRUCTING PARTY: 05/06/2023			
Revision No.	Description	Date	
01	DETAIL/IDENT SURVEY, FLOOR PLANS, ELEVATIONS & 3D MODEL	09/05/2023	
02			
03			
0.4			

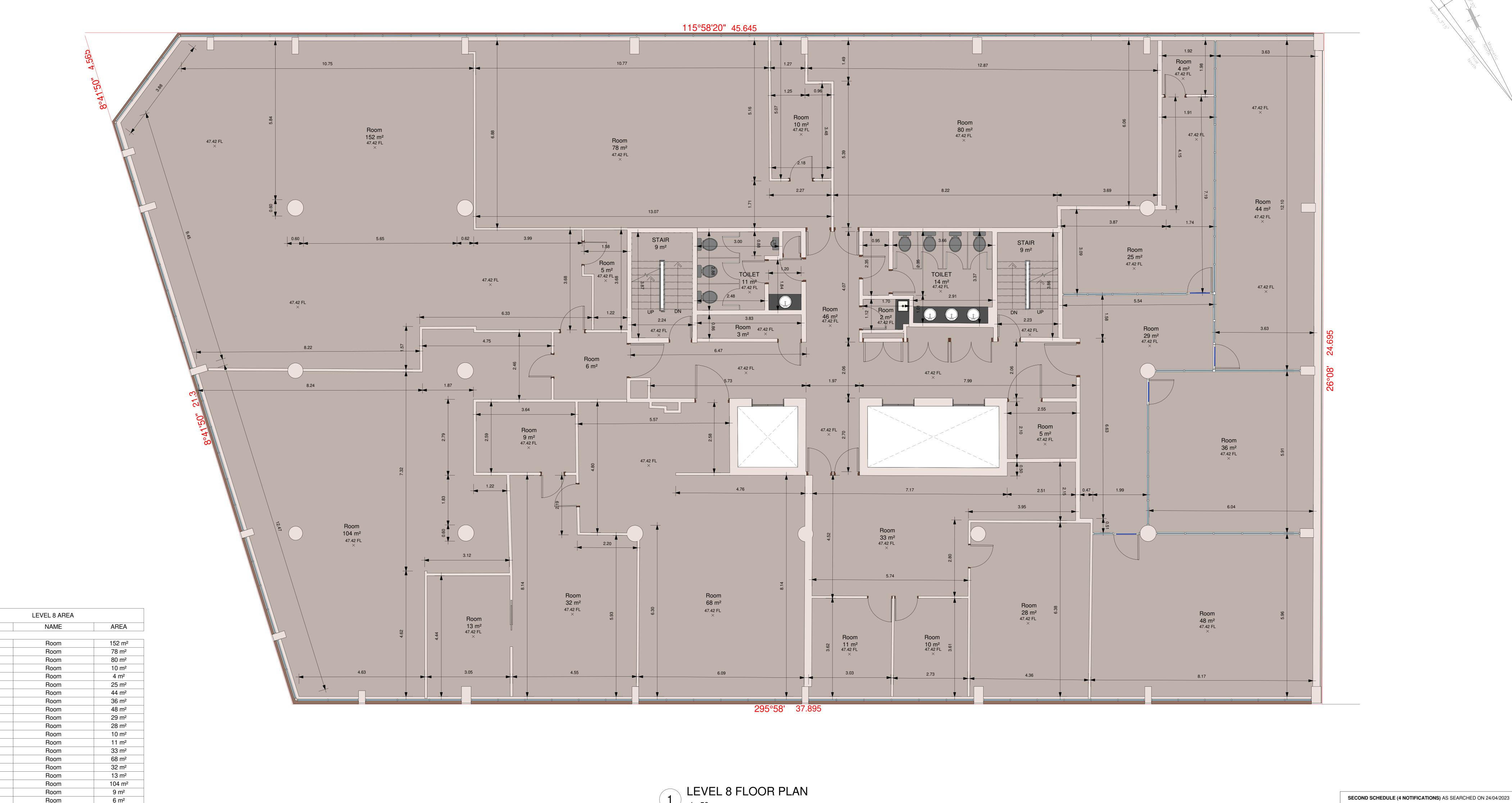
SECOND SCHEDULE (4 NOTIFICATIONS) AS SEARCHED ON 24/04/2023 1. RESERVATIONS AND CONDITIONS IN THE CROWN GRANT(S) 2. LAND EXCLUDES THE ROAD(S) SHOWN IN DP 553194 3. PREMISES KNOWN AS 8 - 24 KIPPAX STREET, SURRY HILLS 4. I32839 LEASE TO SYDNEY ELECTRICITY OF PART BEING SUBSTATION NO.3164 TOGETHER WITH RIGHT OF WAY SHOWN IN PLAN WITH M695704. EXPIRES 31.8.2041 AK971351 LEASE OF LEASE I32839 TO BLUE ASSET PARTNER PTY LTD, ERIC ALPHA ASSET CORPORATION 1 PTY LTD, ERIC ALPHA ASSET CORPORATION 2 PTY LTD, ERIC ALPHA ASSET CORPORATION

3 PTY LTD & ERIC ALPHA ASSET CORPORATION 4 PTY LTD EXPIRES: SEE DEALING. CLAUSE 2.3 (b) (ii). AK971352 LEASE OF LEASE AK971351 TO BLUE OP PARTNER PTY LTD, ERIC ALPHA OPERATOR CORPORATION 1 PTY LTD, ERIC ALPHA OPERATOR CORPORATION 2 PTY LTD, ERIC ALPHA OPERATOR CORPORATION 3 PTY LTD & ERIC ALPHA OPERATOR CORPORATION 4 PTY LTD EXPIRES: SEE DEALING. CLAUSE 12.1 AK971502 MORTGAGE OF LEASE AK971351 TO ANZ FIDUCIARY SERVICES PTY LTD AK971571 CHANGE OF NAME AFFECTING LEASE I32839 LESSEE NOW

ALPHA DISTRIBUTION MINISTERIAL HOLDING CORPORATION

A) SERVICES SHOWN HAVE BEEN DERIVED FROM VISUAL EVIDENCE APPARENT AT THE TIME OF SURVEY. SERVICES MAY EXIST WHICH ARE NOT SHOWN. THE RELEVANT SERVICE AUTHORITY SHOULD BE CONTACTED TO VERIFY THE EXISTENCE AND POSITION OF SERVICES PRIOR TO THE COMMENCEMENT OF ANY CONSTRUCTION OR EXCAVATION. B) DIAMETER, HEIGHT & SPREAD OF TREES ARE APPROXIMATE ONLY. C) LEVELS SHOWN ARE OF AUSTRALIAN HEIGHT DATUM. ORIGIN OF LEVELS: PM53243 RL 18.302 (AHD), CLASS LC D) USE STATED DIMENSIONS. DO NOT SCALE. E) THESE NOTES FORM PART OF THIS PLAN AND CANNOT BE REMOVED. F) NO COVENANTS AND/OR RESTRICTIONS HAVE BEEN INVESTIGATED

BY C & A SURVEYORS PTY LTD. AHD SURVEYED BY: TS DATUM: SURVEY DATE: 26/04/2023 DRAWN BY: DATE DRAWN: 29/04/2023 | SCALE: @A0 24874-23 | SHEET: 22 OF 34



AUSTRALIAN HEIGHT DATUM PAV **PAVERS POWER POLE AWNING** REDUCED LEVEL BENCH MARK ROOF RIDGE CONCRETE STAIRS CONCRETE SURFACE DIAMETER/HEIGHT/SPREAD SC SERVICE COVER DOOR

46 m<sup>2</sup>

 $5 \text{ m}^2$ 

 $3 \text{ m}^2$ 

 $2 \text{ m}^2$ 

 $5 \text{ m}^2$ 

9 m<sup>2</sup>

 $9 \text{ m}^2$ 

11 m<sup>2</sup>

14 m<sup>2</sup>

TOP OF WINDOW

STOP VALVE EDGE OF CONCRETE TEL TELSTRA PIT EAVE & GUTTER TOP OF KERB TK FLOOR LEVEL TOP OF WALL GARDEN SERVICE VALVE HYDRANT VEHICLE CROSSING INVERT LEVEL WM WATER METER LAMP POLE WS WT WINDOW SILL

NOTE: THIS SURVEY WAS COMPLETED USING LASER SCANNING TECHNOLOGY AND CONVENTIONAL SURVEY EQUIPMENT. THE DATA WAS ACCURATE AT TIME OF SURVEY TO A TOLERANCE OF ±5MM

THIS PLAN AND THE INFORMATION CONTAINED HEREIN REMAINS THE PROPERTY OF C & A SURVEYORS NSW PTY LTD. IT MUST NOT BE COPIED IN WHOLE OR PART, AND IS NOT TO BE USED FOR ANY PURPOSE OTHER THAN FOR THAT WHICH IT HAS BEEN PREPARED, WITHOUT WRITTEN CONSENT OF C & A SURVEYORS NSW PTY LTD. THIS PLAN HAS BEEN PREPARED FOR THE SOLE USE OF THE INSTRUCTING PARTY

NATURAL SURFACE

Room

Room

Room

Room

Room

STAIR

STAIR

**TOILET** 

**TOILET** 

LEVEL 8

LEVEL 8

LEVEL 8

LEVEL 8

LEVEL 8

LEVEL 8

LEVEL 8

LEVEL 8

LEVEL 8

LEVEL 8

LEVEL 8

LEVEL 8

LEGEND:

AHD AWN

CONC

D/H/S

HYD

C & A SURVEYORS NSW P/L Ph: 9630 9299 Fax: 9638 1199 30 GROSE STREET, PARRAMATTA NSW 2151 info@candasurveyors.com.au www.candasurveyors.com.au

DETAIL AND IDENTIFICATION SURVEY, FLOOR PLANS, ELEVATIONS & 3D MODEL OF LOT 3 ON DP547558 AT 8-24 KIPPAX STREET SURRY HILLS

INSTRUCTING PARTY: 05/06/2023			
Revision No.	Description	Date	
01	DETAIL/IDENT SURVEY, FLOOR PLANS, ELEVATIONS & 3D MODEL	09/05/2023	
02			
03			
0.4			

1. RESERVATIONS AND CONDITIONS IN THE CROWN GRANT(S) 2. LAND EXCLUDES THE ROAD(S) SHOWN IN DP 553194 3. PREMISES KNOWN AS 8 - 24 KIPPAX STREET, SURRY HILLS 4. I32839 LEASE TO SYDNEY ELECTRICITY OF PART BEING SUBSTATION NO.3164 TOGETHER WITH RIGHT OF WAY SHOWN IN PLAN WITH M695704. EXPIRES 31.8.2041 AK971351 LEASE OF LEASE I32839 TO BLUE ASSET PARTNER PTY LTD, ERIC ALPHA ASSET CORPORATION 1 PTY LTD, ERIC ALPHA ASSET CORPORATION 2 PTY LTD, ERIC ALPHA ASSET CORPORATION 3 PTY LTD & ERIC ALPHA ASSET CORPORATION 4 PTY LTD EXPIRES: SEE DEALING. CLAUSE 2.3 (b) (ii). AK971352 LEASE OF LEASE AK971351 TO BLUE OP PARTNER PTY LTD, ERIC ALPHA OPERATOR CORPORATION 1 PTY LTD, ERIC ALPHA OPERATOR CORPORATION 2 PTY LTD, ERIC ALPHA OPERATOR

PTY LTD EXPIRES: SEE DEALING. CLAUSE 12.1 AK971502 MORTGAGE OF LEASE AK971351 TO ANZ FIDUCIARY SERVICES PTY LTD AK971571 CHANGE OF NAME AFFECTING LEASE I32839 LESSEE NOW ALPHA DISTRIBUTION MINISTERIAL HOLDING CORPORATION

CORPORATION 3 PTY LTD & ERIC ALPHA OPERATOR CORPORATION 4

A) SERVICES SHOWN HAVE BEEN DERIVED FROM VISUAL EVIDENCE APPARENT AT THE TIME OF SURVEY. SERVICES MAY EXIST WHICH ARE NOT SHOWN. THE RELEVANT SERVICE AUTHORITY SHOULD BE CONTACTED TO VERIFY THE EXISTENCE AND POSITION OF SERVICES PRIOR TO THE COMMENCEMENT OF ANY CONSTRUCTION OR EXCAVATION. B) DIAMETER, HEIGHT & SPREAD OF TREES ARE APPROXIMATE ONLY. C) LEVELS SHOWN ARE OF AUSTRALIAN HEIGHT DATUM. ORIGIN OF LEVELS: PM53243 RL 18.302 (AHD), CLASS LC D) USE STATED DIMENSIONS. DO NOT SCALE. E) THESE NOTES FORM PART OF THIS PLAN AND CANNOT BE REMOVED. F) NO COVENANTS AND/OR RESTRICTIONS HAVE BEEN INVESTIGATED

BY C & A SURVEYORS PTY LTD. AHD | SURVEYED BY: TS DATUM: SURVEY DATE: 26/04/2023 DRAWN BY: DATE DRAWN: 29/04/2023 | SCALE: 1:50@A0 24874-23 | SHEET:



1 LEVEL 8 3D FLOOR PLAN VIEW

**PAVERS** AUSTRALIAN HEIGHT DATUM PAV AHD AWN BM POWER POLE AWNING REDUCED LEVEL BENCH MARK ROOF RIDGE CONC CONCRETE STAIRS CONCRETE SURFACE D/H/S DIAMETER/HEIGHT/SPREAD SC SERVICE COVER DOOR STOP VALVE **EDGE OF CONCRETE** TEL TELSTRA PIT **EAVE & GUTTER** TOP OF KERB TK FLOOR LEVEL TOP OF WALL GARDEN SERVICE VALVE HYD HYDRANT VEHICLE CROSSING

WM

WS WT

WATER METER

TOP OF WINDOW

WINDOW SILL

NOTE: THIS SURVEY WAS COMPLETED USING LASER SCANNING TECHNOLOGY AND CONVENTIONAL SURVEY EQUIPMENT. THE DATA WAS ACCURATE AT TIME OF SURVEY TO A TOLERANCE OF ±5MM

THIS PLAN AND THE INFORMATION CONTAINED HEREIN REMAINS THE PROPERTY OF C & A SURVEYORS NSW PTY LTD. IT MUST NOT BE COPIED IN WHOLE OR PART, AND IS NOT TO BE USED FOR ANY PURPOSE OTHER THAN FOR THAT WHICH IT HAS BEEN PREPARED, WITHOUT WRITTEN CONSENT OF C & A SURVEYORS NSW PTY LTD. THIS PLAN HAS BEEN PREPARED FOR THE SOLE USE OF THE INSTRUCTING PARTY

INVERT LEVEL

NATURAL SURFACE

LAMP POLE

C & A SURVEYORS NSW P/L Ph: 9630 9299 Fax: 9638 1199 30 GROSE STREET, PARRAMATTA NSW 2151 info@candasurveyors.com.au www.candasurveyors.com.au

DETAIL AND IDENTIFICATION SURVEY, FLOOR PLANS, ELEVATIONS & 3D MODEL OF LOT 3 ON DP547558 AT 8-24 KIPPAX STREET SURRY HILLS

INSTRUCTING PARTY: 05/06/2023		
Revision No.	Description	Date
01	DETAIL/IDENT SURVEY, FLOOR PLANS, ELEVATIONS & 3D MODEL	09/05/2023
02		
03		
04		

1. RESERVATIONS AND CONDITIONS IN THE CROWN GRANT(S) 2. LAND EXCLUDES THE ROAD(S) SHOWN IN DP 553194 3. PREMISES KNOWN AS 8 - 24 KIPPAX STREET, SURRY HILLS 4. I32839 LEASE TO SYDNEY ELECTRICITY OF PART BEING SUBSTATION NO.3164 TOGETHER WITH RIGHT OF WAY SHOWN IN PLAN WITH M695704. EXPIRES 31.8.2041 AK971351 LEASE OF LEASE I32839 TO BLUE ASSET PARTNER PTY LTD, ERIC ALPHA ASSET CORPORATION 1 PTY LTD, ERIC ALPHA ASSET CORPORATION 2 PTY LTD, ERIC ALPHA ASSET CORPORATION 3 PTY LTD & ERIC ALPHA ASSET CORPORATION 4 PTY LTD EXPIRES: SEE DEALING. CLAUSE 2.3 (b) (ii). AK971352 LEASE OF LEASE AK971351 TO BLUE OP PARTNER PTY

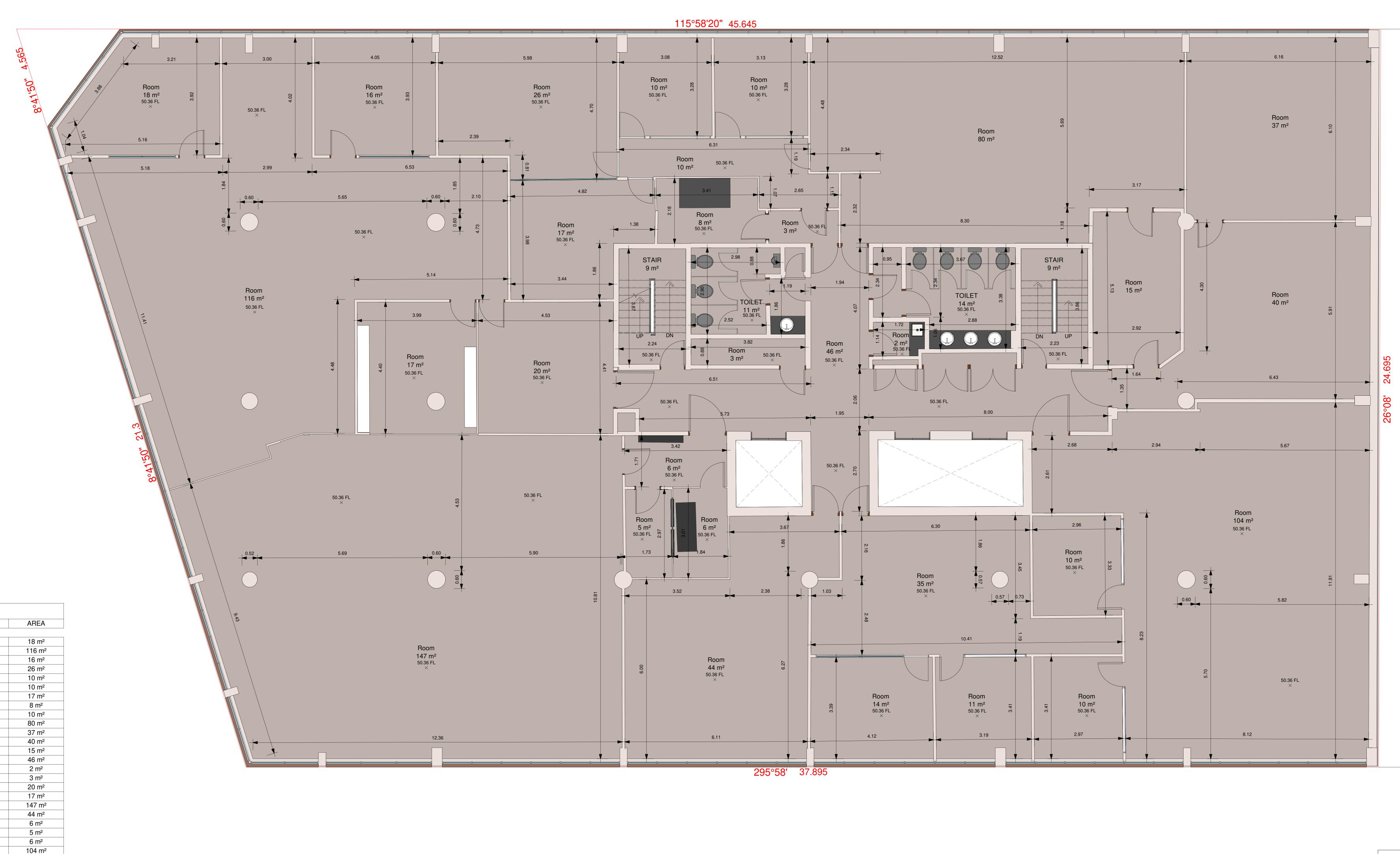
CORPORATION 3 PTY LTD & ERIC ALPHA OPERATOR CORPORATION 4 PTY LTD EXPIRES: SEE DEALING. CLAUSE 12.1 AK971502 MORTGAGE OF LEASE AK971351 TO ANZ FIDUCIARY SERVICES PTY LTD AK971571 CHANGE OF NAME AFFECTING LEASE I32839 LESSEE NOW

LTD, ERIC ALPHA OPERATOR CORPORATION 1 PTY LTD, ERIC ALPHA OPERATOR CORPORATION 2 PTY LTD, ERIC ALPHA OPERATOR

ALPHA DISTRIBUTION MINISTERIAL HOLDING CORPORATION

A) SERVICES SHOWN HAVE BEEN DERIVED FROM VISUAL EVIDENCE APPARENT AT THE TIME OF SURVEY. SERVICES MAY EXIST WHICH ARE NOT SHOWN. THE RELEVANT SERVICE AUTHORITY SHOULD BE CONTACTED TO VERIFY THE EXISTENCE AND POSITION OF SERVICES PRIOR TO THE COMMENCEMENT OF ANY CONSTRUCTION OR EXCAVATION. B) DIAMETER, HEIGHT & SPREAD OF TREES ARE APPROXIMATE ONLY. C) LEVELS SHOWN ARE OF AUSTRALIAN HEIGHT DATUM. ORIGIN OF LEVELS: PM53243 RL 18.302 (AHD), CLASS LC D) USE STATED DIMENSIONS. DO NOT SCALE. E) THESE NOTES FORM PART OF THIS PLAN AND CANNOT BE REMOVED. F) NO COVENANTS AND/OR RESTRICTIONS HAVE BEEN INVESTIGATED

BY C & A SURVEYORS PTY LTD. AHD SURVEYED BY: TS DATUM: SURVEY DATE: 26/04/2023 DRAWN BY: DATE DRAWN: 29/04/2023 | SCALE: @A0 24874-23 | SHEET: 24 OF 34



LEVEL 9 FLOOR PLAN

NOTE: THIS SURVEY WAS COMPLETED USING LASER SCANNING TECHNOLOGY AND CONVENTIONAL SURVEY EQUIPMENT. THE DATA WAS ACCURATE AT TIME OF SURVEY

THIS PLAN AND THE INFORMATION CONTAINED HEREIN REMAINS THE PROPERTY OF C & A SURVEYORS NSW PTY LTD. IT MUST NOT BE COPIED IN WHOLE OR PART, AND IS NOT TO BE USED FOR ANY PURPOSE OTHER THAN FOR THAT WHICH IT HAS BEEN PREPARED, WITHOUT WRITTEN CONSENT OF C & A SURVEYORS NSW PTY LTD. THIS PLAN HAS BEEN PREPARED FOR THE SOLE USE OF THE INSTRUCTING PARTY

LEVEL 9 AREA

Room

STAIR

TOILET

TOILET

AUSTRALIAN HEIGHT DATUM PAV

DIAMETER/HEIGHT/SPREAD SC

TEL

TK

WM

WS WT

10 m<sup>2</sup>

35 m<sup>2</sup>

14 m<sup>2</sup>

11 m<sup>2</sup>

10 m<sup>2</sup>

 $3 \text{ m}^2$ 

9 m<sup>2</sup>

 $9 \text{ m}^2$ 

14 m²

11 m<sup>2</sup>

**PAVERS** 

STAIRS

**POWER POLE** 

ROOF RIDGE

STOP VALVE

TELSTRA PIT

TOP OF KERB

TOP OF WALL

SERVICE VALVE

WATER METER

TOP OF WINDOW

WINDOW SILL

VEHICLE CROSSING

REDUCED LEVEL

SERVICE COVER

LEVEL 9

LEVEL 9

LEVEL 9

LEVEL 9

LEVEL 9

LEVEL 9

LEVEL 9 LEVEL 9

LEVEL 9

LEVEL 9 LEVEL 9 LEVEL 9

LEVEL 9

LEVEL 9

LEVEL 9

LEVEL 9 LEVEL 9 LEVEL 9

LEVEL 9

LEVEL 9

LEVEL 9

LEVEL 9

LEVEL 9

LEVEL 9

LEVEL 9

LEVEL 9

LEVEL 9

LEVEL 9

LEVEL 9

LEGEND:

AHD AWN

CONC

D/H/S

HYD

**AWNING** 

DOOR

BENCH MARK

CONCRETE SURFACE

EDGE OF CONCRETE

NATURAL SURFACE

EAVE & GUTTER

FLOOR LEVEL

INVERT LEVEL

LAMP POLE

GARDEN

HYDRANT

CONCRETE

C & A SURVEYORS NSW P/L Ph: 9630 9299 Fax: 9638 1199 30 GROSE STREET, PARRAMATTA NSW 2151 info@candasurveyors.com.au www.candasurveyors.com.au

TO A TOLERANCE OF ±5MM

DETAIL AND IDENTIFICATION SURVEY, FLOOR PLANS, ELEVATIONS & 3D MODEL OF LOT 3 ON DP547558 AT 8-24 KIPPAX STREET SURRY HILLS

INSTRUCTING PARTY: 05/06/2023		
Revision No.	Description	Date
01	DETAIL/IDENT SURVEY, FLOOR PLANS, ELEVATIONS & 3D MODEL	09/05/2023
02		
03		
0.4		

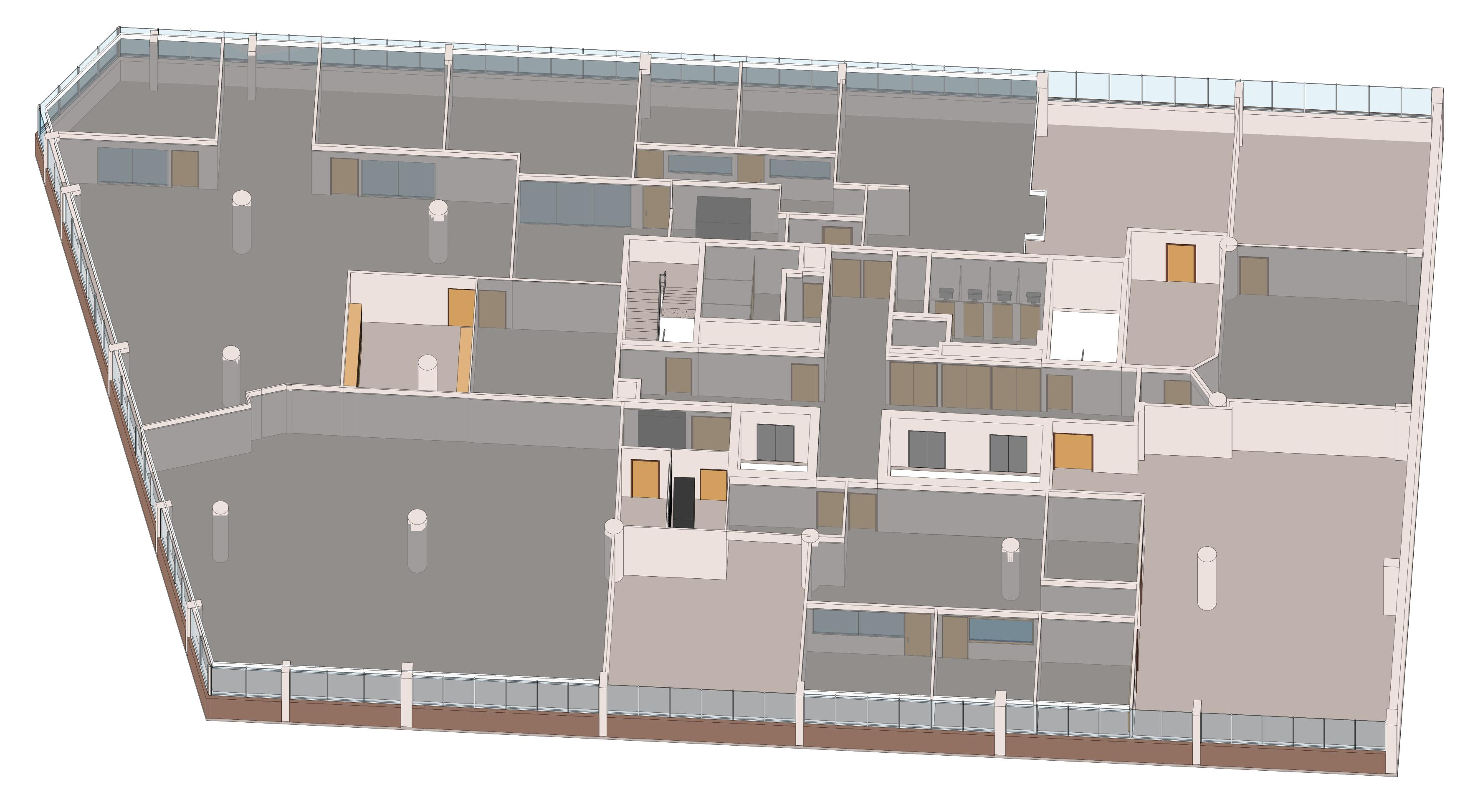
SECOND SCHEDULE (4 NOTIFICATIONS) AS SEARCHED ON 24/04/2023 1. RESERVATIONS AND CONDITIONS IN THE CROWN GRANT(S) 2. LAND EXCLUDES THE ROAD(S) SHOWN IN DP 553194 3. PREMISES KNOWN AS 8 - 24 KIPPAX STREET, SURRY HILLS 4. I32839 LEASE TO SYDNEY ELECTRICITY OF PART BEING SUBSTATION NO.3164 TOGETHER WITH RIGHT OF WAY SHOWN IN PLAN WITH M695704. EXPIRES 31.8.2041 AK971351 LEASE OF LEASE I32839 TO BLUE ASSET PARTNER PTY LTD, ERIC ALPHA ASSET CORPORATION 1 PTY LTD, ERIC ALPHA ASSET CORPORATION 2 PTY LTD, ERIC ALPHA ASSET CORPORATION 3 PTY LTD & ERIC ALPHA ASSET CORPORATION 4 PTY LTD EXPIRES: SEE DEALING. CLAUSE 2.3 (b) (ii). AK971352 LEASE OF LEASE AK971351 TO BLUE OP PARTNER PTY LTD, ERIC ALPHA OPERATOR CORPORATION 1 PTY LTD, ERIC ALPHA OPERATOR CORPORATION 2 PTY LTD, ERIC ALPHA OPERATOR

PTY LTD EXPIRES: SEE DEALING. CLAUSE 12.1 AK971502 MORTGAGE OF LEASE AK971351 TO ANZ FIDUCIARY SERVICES PTY LTD AK971571 CHANGE OF NAME AFFECTING LEASE I32839 LESSEE NOW ALPHA DISTRIBUTION MINISTERIAL HOLDING CORPORATION

CORPORATION 3 PTY LTD & ERIC ALPHA OPERATOR CORPORATION 4

A) SERVICES SHOWN HAVE BEEN DERIVED FROM VISUAL EVIDENCE APPARENT AT THE TIME OF SURVEY. SERVICES MAY EXIST WHICH ARE NOT SHOWN. THE RELEVANT SERVICE AUTHORITY SHOULD BE CONTACTED TO VERIFY THE EXISTENCE AND POSITION OF SERVICES PRIOR TO THE COMMENCEMENT OF ANY CONSTRUCTION OR EXCAVATION. B) DIAMETER, HEIGHT & SPREAD OF TREES ARE APPROXIMATE ONLY. C) LEVELS SHOWN ARE OF AUSTRALIAN HEIGHT DATUM. ORIGIN OF LEVELS: PM53243 RL 18.302 (AHD), CLASS LC D) USE STATED DIMENSIONS. DO NOT SCALE. E) THESE NOTES FORM PART OF THIS PLAN AND CANNOT BE REMOVED. F) NO COVENANTS AND/OR RESTRICTIONS HAVE BEEN INVESTIGATED

BY C & A SURVEYORS PTY LTD. AHD | SURVEYED BY: TS DATUM: SURVEY DATE: 26/04/2023 DRAWN BY: DATE DRAWN: 29/04/2023 | SCALE: 1:50@A0 24874-23 | SHEET:



1 LEVEL 9 3D FLOOR PLAN VIEW

AUSTRALIAN HEIGHT DATUM PAV **PAVERS** AHD AWN BM POWER POLE AWNING REDUCED LEVEL **BENCH MARK** ROOF RIDGE CONC CONCRETE STAIRS CONCRETE SURFACE D/H/S DIAMETER/HEIGHT/SPREAD SC SERVICE COVER DOOR STOP VALVE EDGE OF CONCRETE TEL TELSTRA PIT **EAVE & GUTTER** TOP OF KERB ΤK FLOOR LEVEL TOP OF WALL GDN HYD GARDEN SERVICE VALVE HYDRANT VEHICLE CROSSING INVERT LEVEL WM WATER METER LAMP POLE WS WT WINDOW SILL NATURAL SURFACE TOP OF WINDOW

**NOTE:** THIS SURVEY WAS COMPLETED USING LASER SCANNING TECHNOLOGY AND CONVENTIONAL SURVEY EQUIPMENT. THE DATA WAS ACCURATE AT TIME OF SURVEY TO A TOLERANCE OF ±5MM

THIS PLAN AND THE INFORMATION CONTAINED HEREIN REMAINS THE PROPERTY OF C & A SURVEYORS NSW PTY LTD. IT MUST NOT BE COPIED IN WHOLE OR PART, AND IS NOT TO BE USED FOR ANY PURPOSE OTHER THAN FOR THAT WHICH IT HAS BEEN PREPARED, WITHOUT WRITTEN CONSENT OF C & A SURVEYORS NSW PTY LTD. THIS PLAN HAS BEEN PREPARED FOR THE SOLE USE OF THE INSTRUCTING PARTY

C & A SURVEYORS NSW P/L

Ph: 9630 9299 Fax: 9638 1199

30 GROSE STREET,

PARRAMATTA NSW 2151

info@candasurveyors.com.au

www.candasurveyors.com.au

DETAIL AND IDENTIFICATION SURVEY, FLOOR PLANS, ELEVATIONS & 3D MODEL OF LOT 3 ON DP547558 AT 8-24 KIPPAX STREET SURRY HILLS

 SECOND SCHEDULE (4 NOTIFICATIONS) AS SEARCHED ON 24/04/2023 1. RESERVATIONS AND CONDITIONS IN THE CROWN GRANT(S) 2. LAND EXCLUDES THE ROAD(S) SHOWN IN DP 553194 3. PREMISES KNOWN AS 8 - 24 KIPPAX STREET, SURRY HILLS 4. I32839 LEASE TO SYDNEY ELECTRICITY OF PART BEING SUBSTATION NO.3164 TOGETHER WITH RIGHT OF WAY SHOWN IN PLAN WITH M695704. EXPIRES 31.8.2041 AK971351 LEASE OF LEASE I32839 TO BLUE ASSET PARTNER PTY LTD, ERIC ALPHA ASSET CORPORATION 1 PTY LTD, ERIC ALPHA ASSET CORPORATION 2 PTY LTD, ERIC ALPHA ASSET CORPORATION 3 PTY LTD & ERIC ALPHA ASSET CORPORATION 4 PTY LTD EXPIRES: SEE DEALING. CLAUSE 2.3 (b) (ii). AK971352 LEASE OF LEASE AK971351 TO BLUE OP PARTNER PTY LTD, ERIC ALPHA OPERATOR CORPORATION 1 PTY LTD, ERIC ALPHA OPERATOR CORPORATION 2 PTY LTD, ERIC ALPHA OPERATOR CORPORATION 3 PTY LTD & ERIC ALPHA OPERATOR CORPORATION 4

AK971502 MORTGAGE OF LEASE AK971351 TO ANZ FIDUCIARY SERVICES PTY LTD AK971571 CHANGE OF NAME AFFECTING LEASE I32839 LESSEE NOW ALPHA DISTRIBUTION MINISTERIAL HOLDING CORPORATION

PTY LTD EXPIRES: SEE DEALING. CLAUSE 12.1

NOTES:

A) SERVICES SHOWN HAVE BEEN DERIVED FROM VISUAL EVIDENCE APPARENT AT THE TIME OF SURVEY. SERVICES MAY EXIST WHICH ARE NOT SHOWN. THE RELEVANT SERVICE AUTHORITY SHOULD BE CONTACTED TO VERIFY THE EXISTENCE AND POSITION OF SERVICES PRIOR TO THE COMMENCEMENT OF ANY CONSTRUCTION OR EXCAVATION.

B) DIAMETER, HEIGHT & SPREAD OF TREES ARE APPROXIMATE ONLY.

C) LEVELS SHOWN ARE OF AUSTRALIAN HEIGHT DATUM.

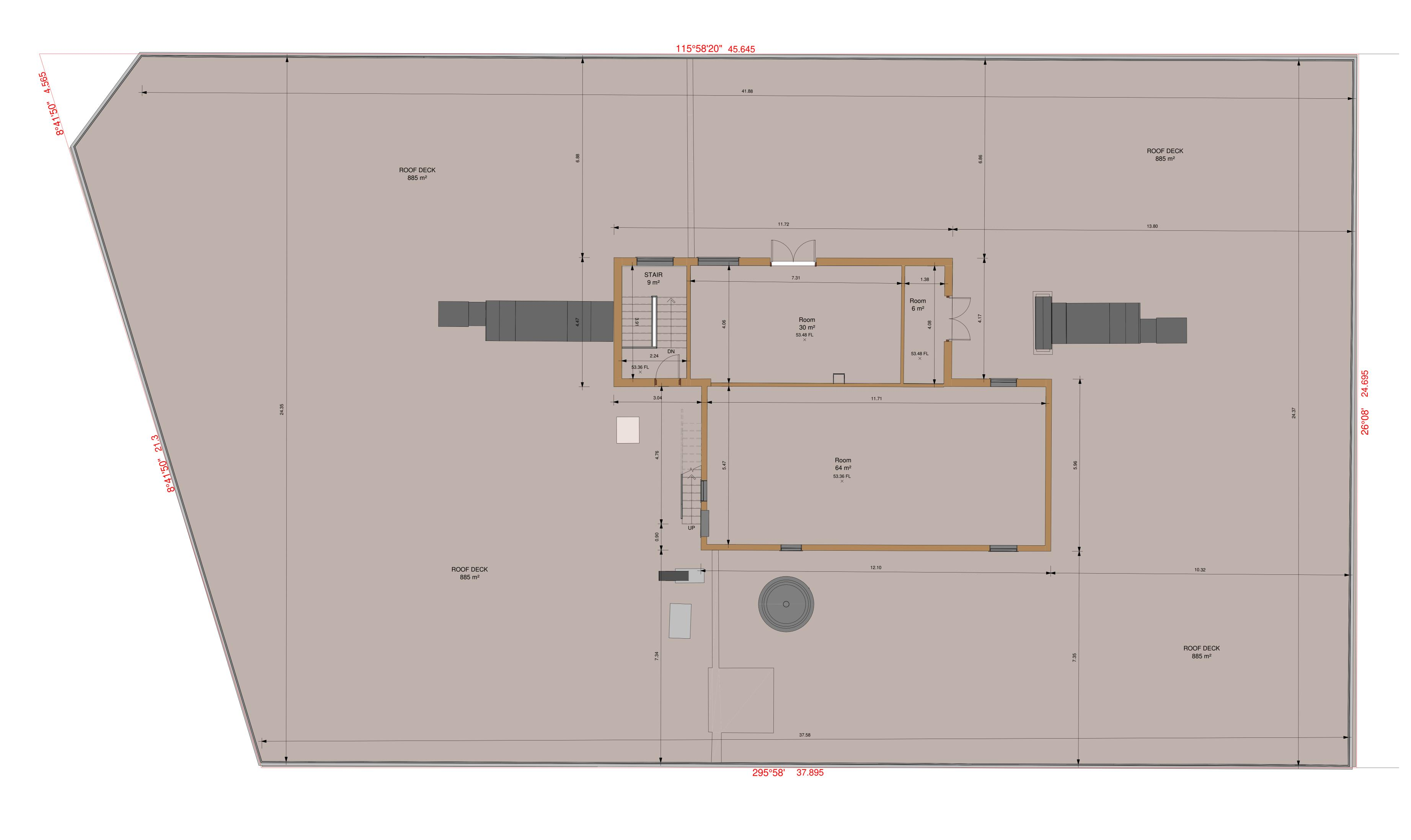
ORIGIN OF LEVELS: PM53243 RL 18.302 (AHD), CLASS LC

D) USE STATED DIMENSIONS. DO NOT SCALE.

E) THESE NOTES FORM PART OF THIS PLAN AND CANNOT BE REMOVED.

F) NO COVENANTS AND/OR RESTRICTIONS HAVE BEEN INVESTIGATED

DATUM: AHD SURVEYED BY: TS
SURVEY DATE: 26/04/2023 DRAWN BY: DT
DATE DRAWN: 29/04/2023 SCALE: @A0
REFERENCE: 24874-23 SHEET: 26 OF 34



ROOF AREA				
LEVEL	NAME	AREA		
ROOF	ROOF DECK	885 m²		
ROOF	Room	30 m <sup>2</sup>		
ROOF	Room	6 m <sup>2</sup>		
ROOF	Room	64 m²		
ROOF	STAIR	9 m²		

THIS PLAN AND THE INFORMATION CONTAINED HEREIN REMAINS THE PROPERTY OF C & A SURVEYORS NSW PTY

WHICH IT HAS BEEN PREPARED, WITHOUT WRITTEN

HAS BEEN PREPARED FOR THE SOLE USE OF THE

INSTRUCTING PARTY

LTD. IT MUST NOT BE COPIED IN WHOLE OR PART, AND IS NOT TO BE USED FOR ANY PURPOSE OTHER THAN FOR THAT

CONSENT OF C & A SURVEYORS NSW PTY LTD. THIS PLAN

AUSTRALIAN HEIGHT DATUM PAV **PAVERS** AHD AWN BM POWER POLE AWNING REDUCED LEVEL BENCH MARK ROOF RIDGE CONC CONCRETE STAIRS CONCRETE SURFACE D/H/S DIAMETER/HEIGHT/SPREAD SC SERVICE COVER DOOR STOP VALVE EDGE OF CONCRETE TEL TELSTRA PIT **EAVE & GUTTER** TOP OF KERB TK FLOOR LEVEL TOP OF WALL GARDEN SERVICE VALVE HYD HYDRANT VEHICLE CROSSING INVERT LEVEL WM WATER METER LAMP POLE WS WT WINDOW SILL NATURAL SURFACE TOP OF WINDOW

NOTE: THIS SURVEY WAS COMPLETED USING LASER SCANNING TECHNOLOGY AND CONVENTIONAL SURVEY EQUIPMENT. THE DATA WAS ACCURATE AT TIME OF SURVEY TO A TOLERANCE OF ±5MM

C & A SURVEYORS NSW P/L Ph: 9630 9299 Fax: 9638 1199 30 GROSE STREET, PARRAMATTA NSW 2151 info@candasurveyors.com.au www.candasurveyors.com.au

DETAIL AND IDENTIFICATION SURVEY, FLOOR PLANS, ELEVATIONS & 3D MODEL OF LOT 3 ON DP547558 AT 8-24 KIPPAX STREET SURRY HILLS

INSTRUCTING PARTY: 05/06/2023		
Revision No.	Description	Date
01	DETAIL/IDENT SURVEY, FLOOR PLANS, ELEVATIONS & 3D MODEL	09/05/2023
02		
03		
04		

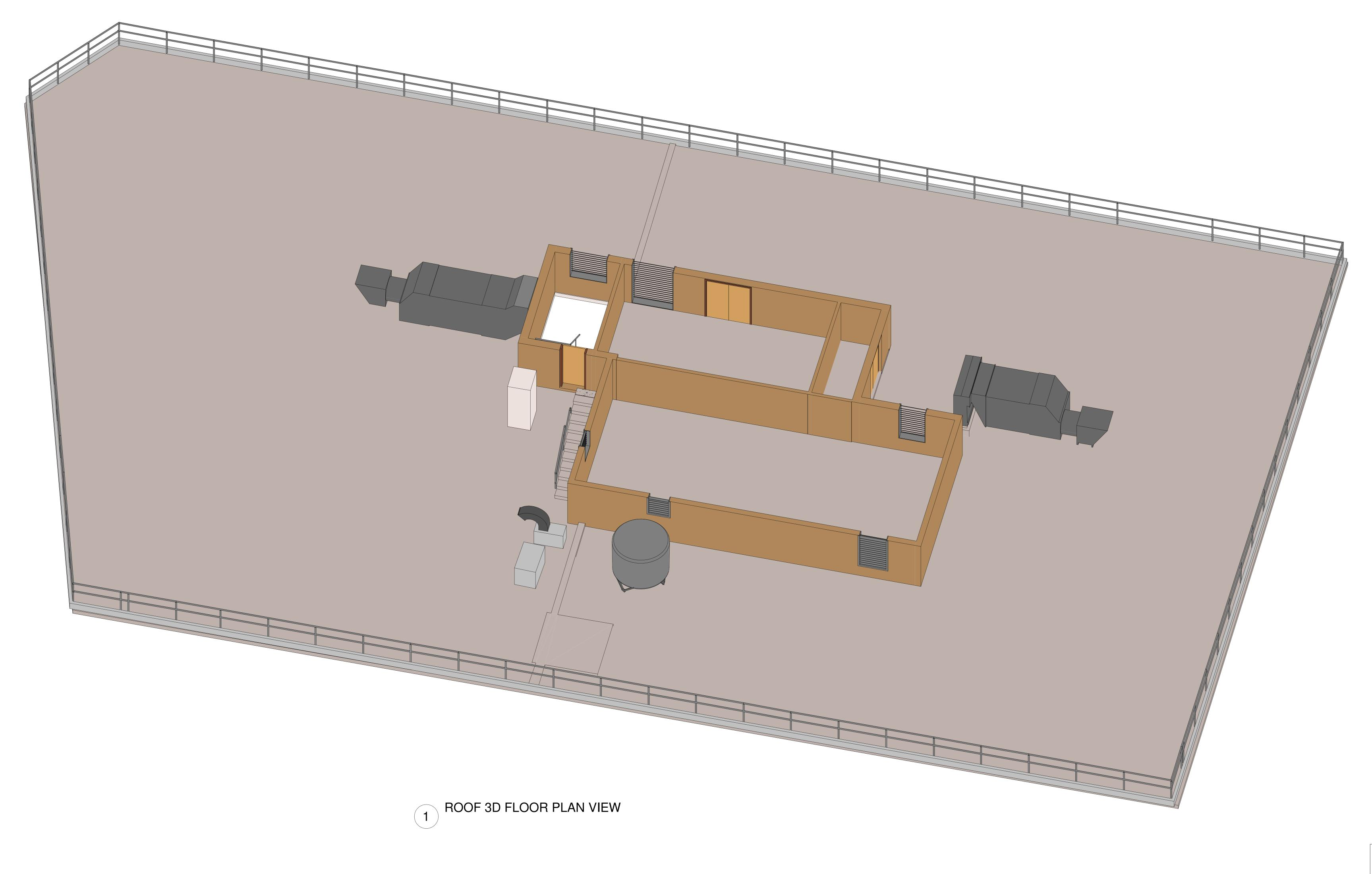
SECOND SCHEDULE (4 NOTIFICATIONS) AS SEARCHED ON 24/04/2023 2. LAND EXCLUDES THE ROAD(S) SHOWN IN DP 553194

1. RESERVATIONS AND CONDITIONS IN THE CROWN GRANT(S) 3. PREMISES KNOWN AS 8 - 24 KIPPAX STREET, SURRY HILLS 4. I32839 LEASE TO SYDNEY ELECTRICITY OF PART BEING SUBSTATION NO.3164 TOGETHER WITH RIGHT OF WAY SHOWN IN PLAN WITH M695704. EXPIRES 31.8.2041 AK971351 LEASE OF LEASE I32839 TO BLUE ASSET PARTNER PTY LTD, ERIC ALPHA ASSET CORPORATION 1 PTY LTD, ERIC ALPHA ASSET CORPORATION 2 PTY LTD, ERIC ALPHA ASSET CORPORATION 3 PTY LTD & ERIC ALPHA ASSET CORPORATION 4 PTY LTD EXPIRES: SEE DEALING. CLAUSE 2.3 (b) (ii). AK971352 LEASE OF LEASE AK971351 TO BLUE OP PARTNER PTY LTD, ERIC ALPHA OPERATOR CORPORATION 1 PTY LTD, ERIC ALPHA OPERATOR CORPORATION 2 PTY LTD, ERIC ALPHA OPERATOR CORPORATION 3 PTY LTD & ERIC ALPHA OPERATOR CORPORATION 4 PTY LTD EXPIRES: SEE DEALING. CLAUSE 12.1 AK971502 MORTGAGE OF LEASE AK971351 TO ANZ FIDUCIARY

SERVICES PTY LTD AK971571 CHANGE OF NAME AFFECTING LEASE I32839 LESSEE NOW ALPHA DISTRIBUTION MINISTERIAL HOLDING CORPORATION

A) SERVICES SHOWN HAVE BEEN DERIVED FROM VISUAL EVIDENCE APPARENT AT THE TIME OF SURVEY. SERVICES MAY EXIST WHICH ARE NOT SHOWN. THE RELEVANT SERVICE AUTHORITY SHOULD BE CONTACTED TO VERIFY THE EXISTENCE AND POSITION OF SERVICES PRIOR TO THE COMMENCEMENT OF ANY CONSTRUCTION OR EXCAVATION. B) DIAMETER, HEIGHT & SPREAD OF TREES ARE APPROXIMATE ONLY. C) LEVELS SHOWN ARE OF AUSTRALIAN HEIGHT DATUM. ORIGIN OF LEVELS: PM53243 RL 18.302 (AHD), CLASS LC D) USE STATED DIMENSIONS. DO NOT SCALE. E) THESE NOTES FORM PART OF THIS PLAN AND CANNOT BE REMOVED. F) NO COVENANTS AND/OR RESTRICTIONS HAVE BEEN INVESTIGATED BY C & A SURVEYORS PTY LTD.

AHD SURVEYED BY: TS DATUM: SURVEY DATE: 26/04/2023 DRAWN BY: DATE DRAWN: 29/04/2023 | SCALE: 1:50@A0 24874-23 | SHEET:



AUSTRALIAN HEIGHT DATUM PAV **PAVERS** AHD AWN BM POWER POLE AWNING REDUCED LEVEL **BENCH MARK** ROOF RIDGE CONC CONCRETE STAIRS CONCRETE SURFACE D/H/S DIAMETER/HEIGHT/SPREAD SC SERVICE COVER DOOR STOP VALVE **EDGE OF CONCRETE** TEL TELSTRA PIT **EAVE & GUTTER** TOP OF KERB ΤK FLOOR LEVEL TOP OF WALL GDN HYD GARDEN SERVICE VALVE HYDRANT VEHICLE CROSSING INVERT LEVEL WM WATER METER LAMP POLE WS WT WINDOW SILL NATURAL SURFACE

NOTE: THIS SURVEY WAS COMPLETED USING LASER SCANNING TECHNOLOGY AND CONVENTIONAL SURVEY EQUIPMENT. THE DATA WAS ACCURATE AT TIME OF SURVEY TO A TOLERANCE OF ±5MM

THIS PLAN AND THE INFORMATION CONTAINED HEREIN REMAINS THE PROPERTY OF C & A SURVEYORS NSW PTY LTD. IT MUST NOT BE COPIED IN WHOLE OR PART, AND IS NOT TO BE USED FOR ANY PURPOSE OTHER THAN FOR THAT WHICH IT HAS BEEN PREPARED, WITHOUT WRITTEN CONSENT OF C & A SURVEYORS NSW PTY LTD. THIS PLAN HAS BEEN PREPARED FOR THE SOLE USE OF THE

INSTRUCTING PARTY

C & A SURVEYORS NSW P/L Ph: 9630 9299 Fax: 9638 1199 30 GROSE STREET, PARRAMATTA NSW 2151 info@candasurveyors.com.au www.candasurveyors.com.au

TOP OF WINDOW

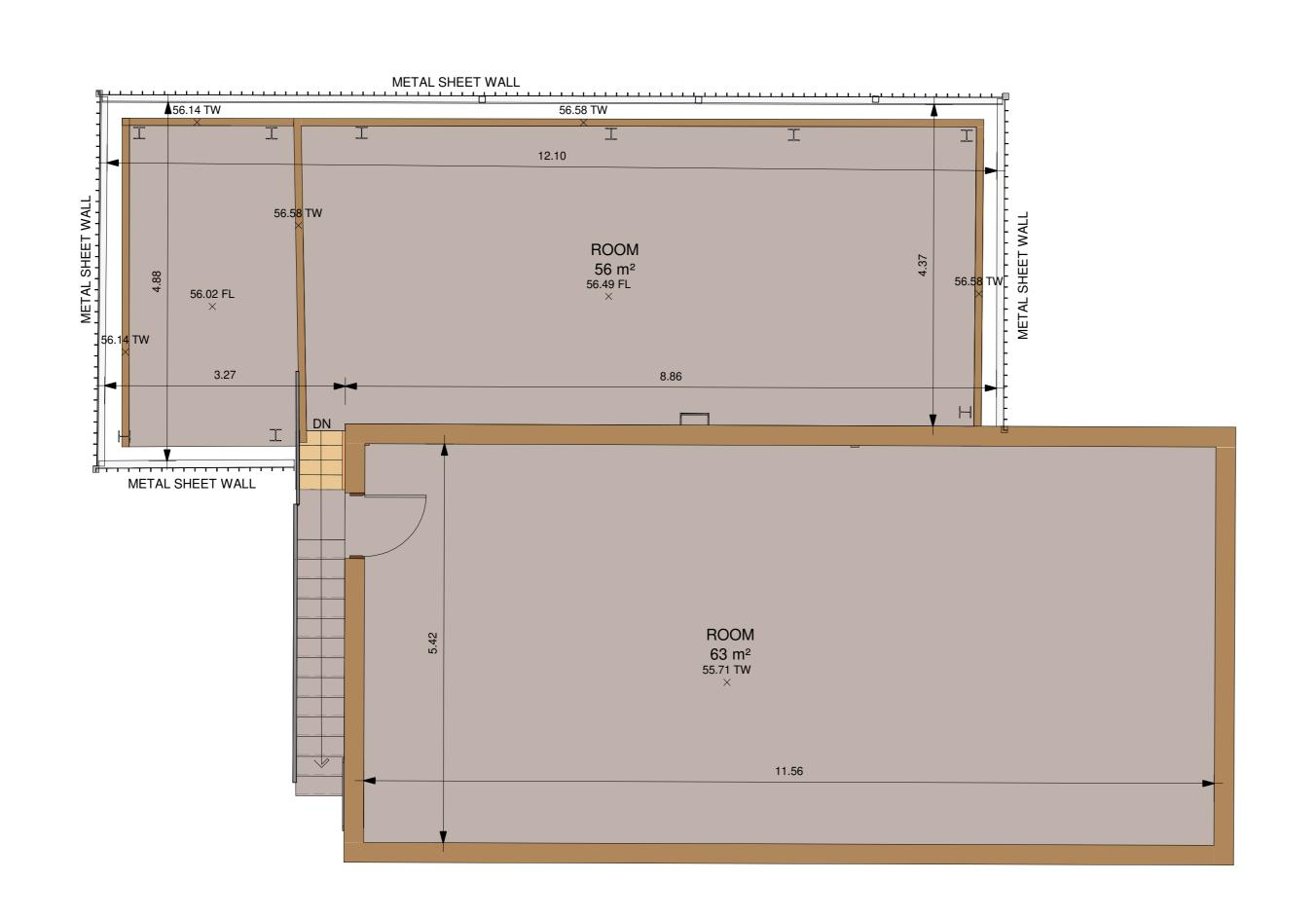
DETAIL AND IDENTIFICATION SURVEY, FLOOR PLANS, ELEVATIONS & 3D MODEL OF LOT 3 ON DP547558 AT 8-24 KIPPAX STREET SURRY HILLS

INSTRUCTING PARTY: 05/06/2023 Revision No. Date DETAIL/IDENT SURVEY, FLOOR PLANS, ELEVATIONS & 3D MODEL 09/05/2023 SECOND SCHEDULE (4 NOTIFICATIONS) AS SEARCHED ON 24/04/2023 1. RESERVATIONS AND CONDITIONS IN THE CROWN GRANT(S) 2. LAND EXCLUDES THE ROAD(S) SHOWN IN DP 553194 3. PREMISES KNOWN AS 8 - 24 KIPPAX STREET, SURRY HILLS 4. I32839 LEASE TO SYDNEY ELECTRICITY OF PART BEING SUBSTATION NO.3164 TOGETHER WITH RIGHT OF WAY SHOWN IN PLAN WITH M695704. EXPIRES 31.8.2041 AK971351 LEASE OF LEASE I32839 TO BLUE ASSET PARTNER PTY LTD, ERIC ALPHA ASSET CORPORATION 1 PTY LTD, ERIC ALPHA ASSET CORPORATION 2 PTY LTD, ERIC ALPHA ASSET CORPORATION 3 PTY LTD & ERIC ALPHA ASSET CORPORATION 4 PTY LTD EXPIRES: SEE DEALING. CLAUSE 2.3 (b) (ii). AK971352 LEASE OF LEASE AK971351 TO BLUE OP PARTNER PTY LTD, ERIC ALPHA OPERATOR CORPORATION 1 PTY LTD, ERIC ALPHA OPERATOR CORPORATION 2 PTY LTD, ERIC ALPHA OPERATOR CORPORATION 3 PTY LTD & ERIC ALPHA OPERATOR CORPORATION 4 PTY LTD EXPIRES: SEE DEALING. CLAUSE 12.1 AK971502 MORTGAGE OF LEASE AK971351 TO ANZ FIDUCIARY SERVICES PTY LTD

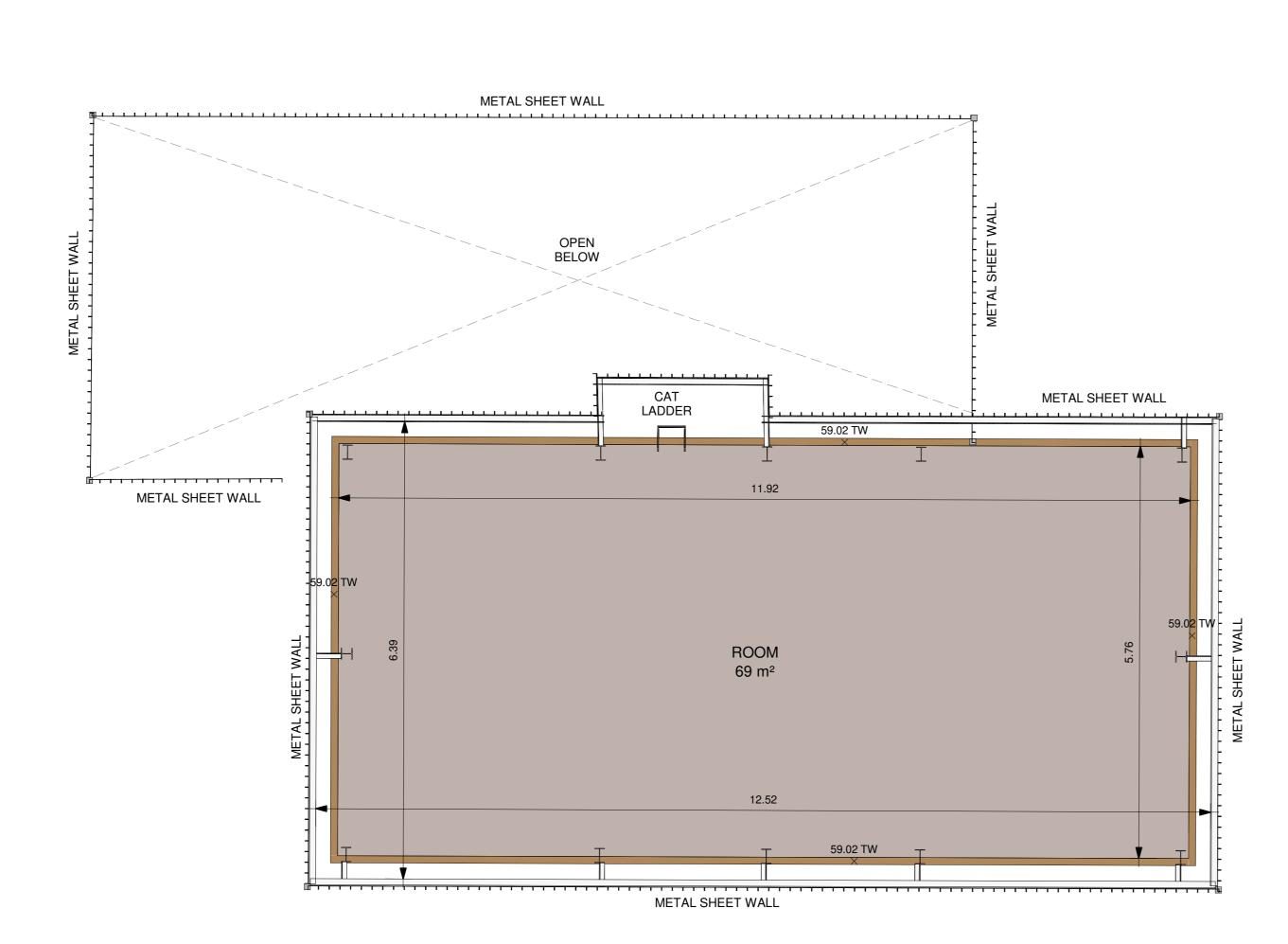
AK971571 CHANGE OF NAME AFFECTING LEASE I32839 LESSEE NOW ALPHA DISTRIBUTION MINISTERIAL HOLDING CORPORATION

A) SERVICES SHOWN HAVE BEEN DERIVED FROM VISUAL EVIDENCE APPARENT AT THE TIME OF SURVEY. SERVICES MAY EXIST WHICH ARE NOT SHOWN. THE RELEVANT SERVICE AUTHORITY SHOULD BE CONTACTED TO VERIFY THE EXISTENCE AND POSITION OF SERVICES PRIOR TO THE COMMENCEMENT OF ANY CONSTRUCTION OR EXCAVATION. B) DIAMETER, HEIGHT & SPREAD OF TREES ARE APPROXIMATE ONLY. C) LEVELS SHOWN ARE OF AUSTRALIAN HEIGHT DATUM. ORIGIN OF LEVELS: PM53243 RL 18.302 (AHD), CLASS LC D) USE STATED DIMENSIONS. DO NOT SCALE. E) THESE NOTES FORM PART OF THIS PLAN AND CANNOT BE REMOVED. F) NO COVENANTS AND/OR RESTRICTIONS HAVE BEEN INVESTIGATED BY C & A SURVEYORS PTY LTD.

AHD SURVEYED BY: TS DATUM: SURVEY DATE: 26/04/2023 DRAWN BY: DATE DRAWN: 29/04/2023 | SCALE: @A0 24874-23 | SHEET: 28 OF 34



UPPER ROOF 1



 UPPER ROOF 1 AREA

 LEVEL
 NAME
 AREA

 UPPER ROOF 1
 ROOM
 56 m²

63 m<sup>2</sup>

	UPPER ROOF 2 AREA				
LEVEL	NAME	AREA			
UPPER ROOF 2	ROOM	69 m²			

ROOM

UPPER ROOF 1

LEGEND: AHD AWN BM CONC CS D/H/S D EC EG FL GDN HYD IL LH NS	AUSTRALIAN HEIGHT DATUM AWNING BENCH MARK CONCRETE CONCRETE SURFACE DIAMETER/HEIGHT/SPREAD DOOR EDGE OF CONCRETE EAVE & GUTTER FLOOR LEVEL GARDEN HYDRANT INVERT LEVEL LAMP POLE NATURAL SURFACE	PAV PP RL RR S SC SV TEL TK TW V VC WM WS WT	PAVERS POWER POLE REDUCED LEVEL ROOF RIDGE STAIRS SERVICE COVER STOP VALVE TELSTRA PIT TOP OF KERB TOP OF WALL SERVICE VALVE VEHICLE CROSSING WATER METER WINDOW SILL TOP OF WINDOW

THIS PLAN AND THE INFORMATION CONTAINED HEREIN REMAINS THE PROPERTY OF C & A SURVEYORS NSW PTY

WHICH IT HAS BEEN PREPARED, WITHOUT WRITTEN

HAS BEEN PREPARED FOR THE SOLE USE OF THE

INSTRUCTING PARTY

LTD. IT MUST NOT BE COPIED IN WHOLE OR PART, AND IS NOT TO BE USED FOR ANY PURPOSE OTHER THAN FOR THAT

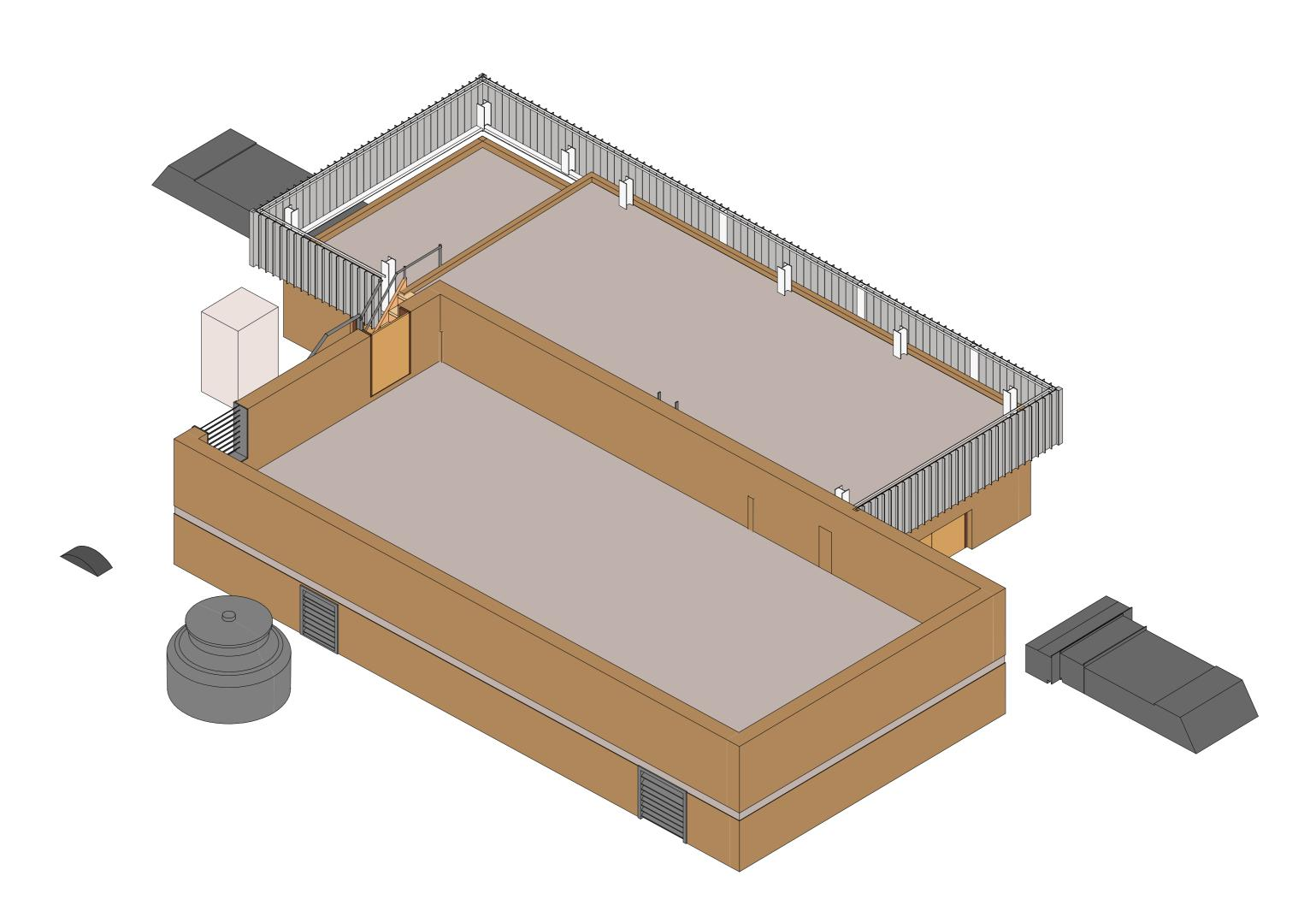
CONSENT OF C & A SURVEYORS NSW PTY LTD. THIS PLAN

NOTE: THIS SURVEY WAS COMPLETED USING LASER SCANNING TECHNOLOGY AND CONVENTIONAL SURVEY EQUIPMENT. THE DATA WAS ACCURATE AT TIME OF SURVEY

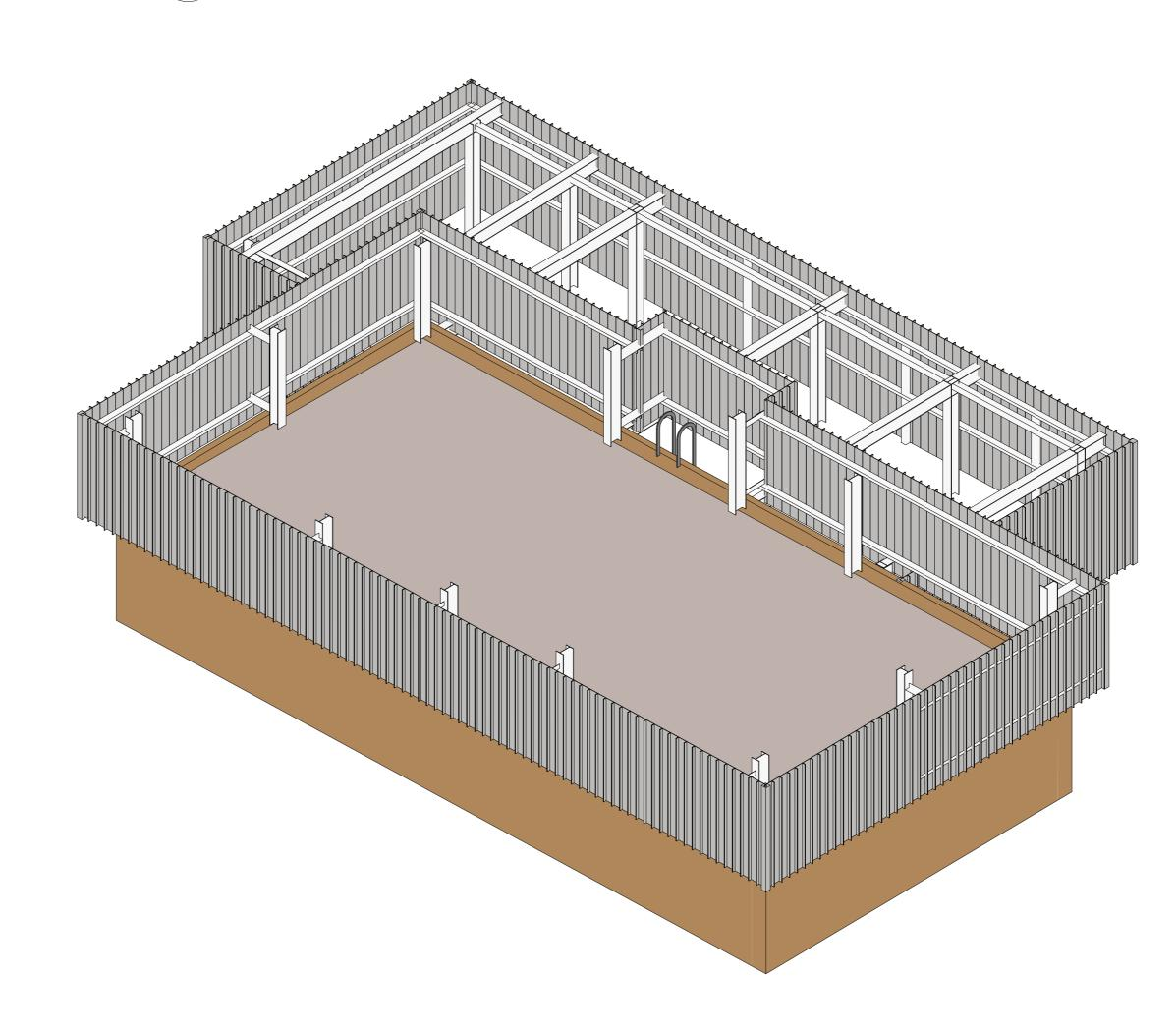
C & A SURVEYORS NSW P/L
Ph: 9630 9299 Fax: 9638 1199
30 GROSE STREET,
PARRAMATTA NSW 2151
info@candasurveyors.com.au
www.candasurveyors.com.au
www.candasurveyors.com.au

TO A TOLERANCE OF ±5MM

DETAIL AND IDENTIFICATION SURVEY, FLOOR PLANS, ELEVATIONS & 3D MODEL OF LOT 3 ON DP547558 AT 8-24 KIPPAX STREET SURRY HILLS



3 UPPER 1 3D FLOOR PLAN VIEW



UPPER 2 3D FLOOR PLAN VIEW

SECOND SCHEDULE (4 NOTIFICATIONS) AS SEARCHED ON 24/04/2023 1. RESERVATIONS AND CONDITIONS IN THE CROWN GRANT(S) 2. LAND EXCLUDES THE ROAD(S) SHOWN IN DP 553194 3. PREMISES KNOWN AS 8 - 24 KIPPAX STREET, SURRY HILLS 4. I32839 LEASE TO SYDNEY ELECTRICITY OF PART BEING SUBSTATION NO.3164 TOGETHER WITH RIGHT OF WAY SHOWN IN PLAN WITH M695704. EXPIRES 31.8.2041 AK971351 LEASE OF LEASE I32839 TO BLUE ASSET PARTNER PTY LTD, ERIC ALPHA ASSET CORPORATION 1 PTY LTD, ERIC ALPHA ASSET CORPORATION 2 PTY LTD, ERIC ALPHA ASSET CORPORATION 3 PTY LTD & ERIC ALPHA ASSET CORPORATION 4 PTY LTD EXPIRES: SEE DEALING. CLAUSE 2.3 (b) (ii). AK971352 LEASE OF LEASE AK971351 TO BLUE OP PARTNER PTY LTD, ERIC ALPHA OPERATOR CORPORATION 1 PTY LTD, ERIC ALPHA OPERATOR CORPORATION 2 PTY LTD, ERIC ALPHA OPERATOR CORPORATION 3 PTY LTD & ERIC ALPHA OPERATOR CORPORATION 4 PTY LTD EXPIRES: SEE DEALING. CLAUSE 12.1

AK971502 MORTGAGE OF LEASE AK971351 TO ANZ FIDUCIARY SERVICES PTY LTD AK971571 CHANGE OF NAME AFFECTING LEASE I32839 LESSEE NOW ALPHA DISTRIBUTION MINISTERIAL HOLDING CORPORATION

ALPHA DISTRIBUTION MINISTERIAL HOLDING CORPORATION

NOTES:

A) SERVICES SHOWN HAVE BEEN DERIVED FROM VISUAL EVIDENCE APPARENT

AT THE TIME OF SURVEY. SERVICES MAY EXIST WHICH ARE NOT SHOWN. THE RELEVANT SERVICE AUTHORITY SHOULD BE CONTACTED TO VERIFY THE EXISTENCE AND POSITION OF SERVICES PRIOR TO THE COMMENCEMENT OF ANY CONSTRUCTION OR EXCAVATION.

B) DIAMETER, HEIGHT & SPREAD OF TREES ARE APPROXIMATE ONLY.

C) LEVELS SHOWN ARE OF AUSTRALIAN HEIGHT DATUM.

ORIGIN OF LEVELS: PM53243 RL 18.302 (AHD), CLASS LC

D) USE STATED DIMENSIONS. DO NOT SCALE.

E) THESE NOTES FORM PART OF THIS PLAN AND CANNOT BE REMOVED.

F) NO COVENANTS AND/OR RESTRICTIONS HAVE BEEN INVESTIGATED BY C & A SURVEYORS PTY LTD.


 DATUM:
 AHD
 SURVEYED BY:
 TS


 SURVEY DATE:
 26/04/2023
 DRAWN BY:
 DT

 DATE DRAWN:
 29/04/2023
 SCALE:
 1:50@A0

 REFERENCE:
 24874-23
 SHEET:
 29 OF 34

IS, ELEVATIONS & 3D MODEL OF LOT 3 ON
DP547558 AT
8-24 KIPPAX STREET SURRY HILLS





24 KIPPAX STREET FRONT ELEVATION
1:100

2 24 KIPPAX STREET REAR ELEVATION 1:100

**PAVERS** AHD AWN AUSTRALIAN HEIGHT DATUM POWER POLE **AWNING** REDUCED LEVEL BENCH MARK ROOF RIDGE CONC CONCRETE STAIRS CONCRETE SURFACE D/H/S DIAMETER/HEIGHT/SPREAD SC SERVICE COVER DOOR STOP VALVE EDGE OF CONCRETE TEL TELSTRA PIT EAVE & GUTTER TOP OF KERB TK FLOOR LEVEL TOP OF WALL GARDEN SERVICE VALVE HYD HYDRANT VEHICLE CROSSING INVERT LEVEL WM WATER METER LAMP POLE WS WT WINDOW SILL NATURAL SURFACE

THIS PLAN AND THE INFORMATION CONTAINED HEREIN REMAINS THE PROPERTY OF C & A SURVEYORS NSW PTY

WHICH IT HAS BEEN PREPARED, WITHOUT WRITTEN

HAS BEEN PREPARED FOR THE SOLE USE OF THE

INSTRUCTING PARTY

LTD. IT MUST NOT BE COPIED IN WHOLE OR PART, AND IS NOT TO BE USED FOR ANY PURPOSE OTHER THAN FOR THAT

CONSENT OF C & A SURVEYORS NSW PTY LTD. THIS PLAN

NOTE: THIS SURVEY WAS COMPLETED USING LASER SCANNING TECHNOLOGY AND CONVENTIONAL SURVEY EQUIPMENT. THE DATA WAS ACCURATE AT TIME OF SURVEY TO A TOLERANCE OF ±5MM

C & A SURVEYORS NSW P/L Ph: 9630 9299 Fax: 9638 1199 30 GROSE STREET, PARRAMATTA NSW 2151 info@candasurveyors.com.au www.candasurveyors.com.au

TOP OF WINDOW

DETAIL AND IDENTIFICATION SURVEY, FLOOR PLANS, ELEVATIONS & 3D MODEL OF LOT 3 ON DP547558 AT 8-24 KIPPAX STREET SURRY HILLS

INSTRUCTING PARTY: 05/06/2023				
Revision No.	Description	Date		
01	DETAIL/IDENT SURVEY, FLOOR PLANS, ELEVATIONS & 3D MODEL	09/05/2023		
02				
03				

SECOND SCHEDULE (4 NOTIFICATIONS) AS SEARCHED ON 24/04/2023 1. RESERVATIONS AND CONDITIONS IN THE CROWN GRANT(S) 2. LAND EXCLUDES THE ROAD(S) SHOWN IN DP 553194 3. PREMISES KNOWN AS 8 - 24 KIPPAX STREET, SURRY HILLS 4. I32839 LEASE TO SYDNEY ELECTRICITY OF PART BEING SUBSTATION NO.3164 TOGETHER WITH RIGHT OF WAY SHOWN IN PLAN WITH M695704. EXPIRES 31.8.2041 AK971351 LEASE OF LEASE I32839 TO BLUE ASSET PARTNER PTY LTD, ERIC ALPHA ASSET CORPORATION 1 PTY LTD, ERIC ALPHA ASSET CORPORATION 2 PTY LTD, ERIC ALPHA ASSET CORPORATION 3 PTY LTD & ERIC ALPHA ASSET CORPORATION 4 PTY LTD EXPIRES: SEE DEALING. CLAUSE 2.3 (b) (ii). AK971352 LEASE OF LEASE AK971351 TO BLUE OP PARTNER PTY LTD, ERIC ALPHA OPERATOR CORPORATION 1 PTY LTD, ERIC ALPHA OPERATOR CORPORATION 2 PTY LTD, ERIC ALPHA OPERATOR CORPORATION 3 PTY LTD & ERIC ALPHA OPERATOR CORPORATION 4 PTY LTD EXPIRES: SEE DEALING. CLAUSE 12.1 AK971502 MORTGAGE OF LEASE AK971351 TO ANZ FIDUCIARY SERVICES PTY LTD

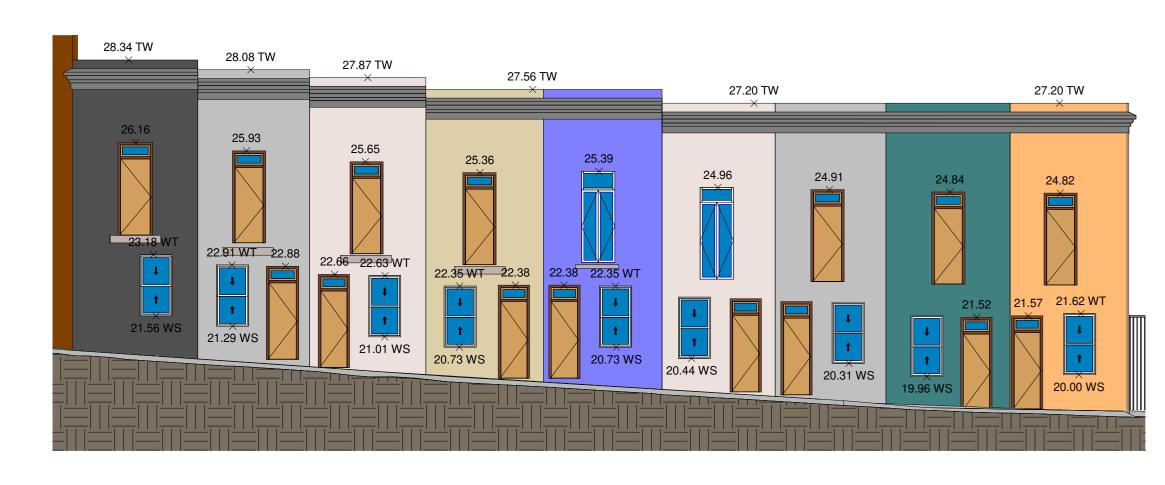
AK971571 CHANGE OF NAME AFFECTING LEASE I32839 LESSEE NOW ALPHA DISTRIBUTION MINISTERIAL HOLDING CORPORATION A) SERVICES SHOWN HAVE BEEN DERIVED FROM VISUAL EVIDENCE APPARENT AT THE TIME OF SURVEY, SERVICES MAY EXIST WHICH ARE NOT SHOWN. THE RELEVANT SERVICE AUTHORITY SHOULD BE CONTACTED TO VERIFY THE EXISTENCE AND POSITION OF SERVICES PRIOR TO THE COMMENCEMENT OF ANY CONSTRUCTION OR EXCAVATION.

B) DIAMETER, HEIGHT & SPREAD OF TREES ARE APPROXIMATE ONLY. C) LEVELS SHOWN ARE OF AUSTRALIAN HEIGHT DATUM. ORIGIN OF LEVELS: PM53243 RL 18.302 (AHD), CLASS LC D) USE STATED DIMENSIONS. DO NOT SCALE. E) THESE NOTES FORM PART OF THIS PLAN AND CANNOT BE REMOVED. F) NO COVENANTS AND/OR RESTRICTIONS HAVE BEEN INVESTIGATED BY C & A SURVEYORS PTY LTD.

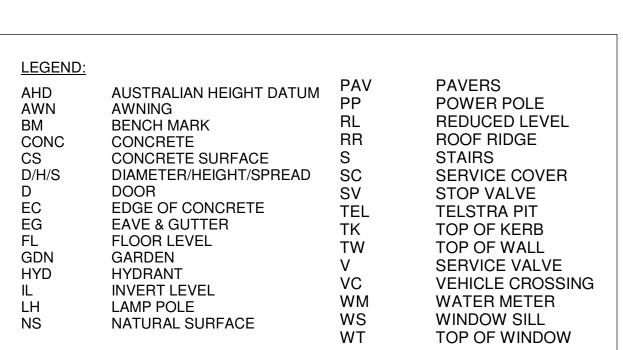
AHD | SURVEYED BY: TS DATUM: SURVEY DATE: 26/04/2023 DRAWN BY: DATE DRAWN: 29/04/2023 | SCALE: 1:100@A0 24874-23 | SHEET:




24 KIPPAX STREET LEFT ELEVATION
1:100



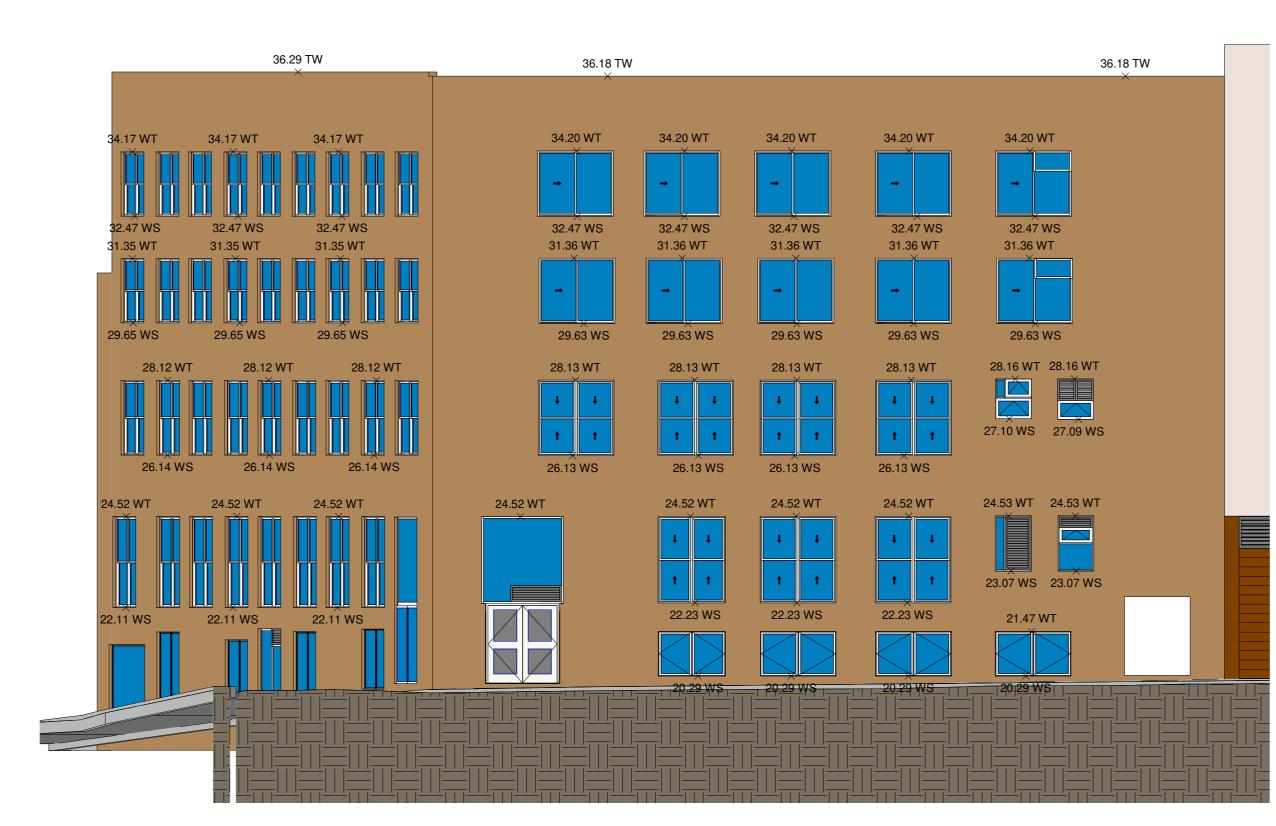
6 17-29 TERRY STREET FRONT ELEVATION



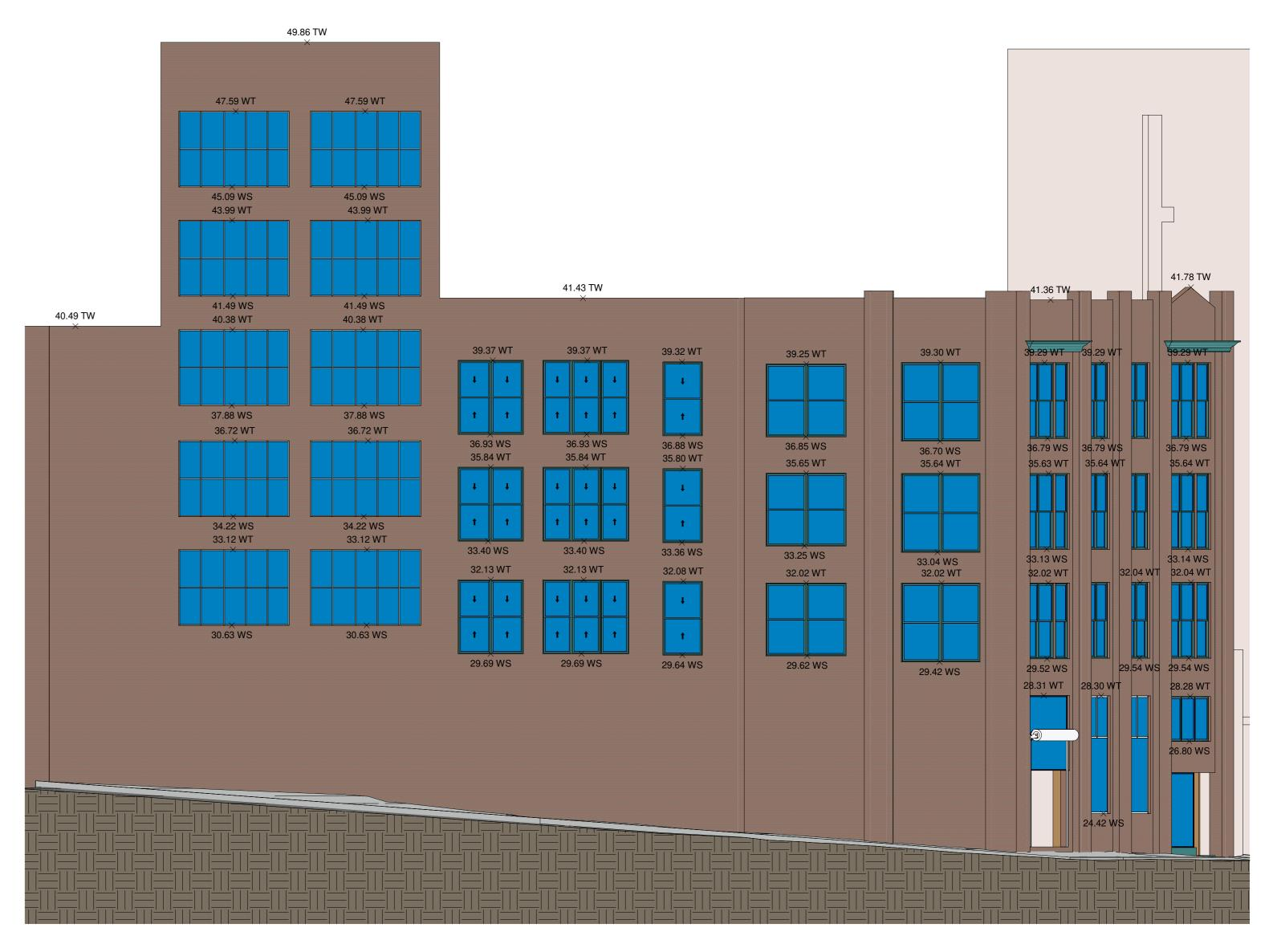
**NOTE:** THIS SURVEY WAS COMPLETED USING LASER SCANNING TECHNOLOGY AND CONVENTIONAL SURVEY EQUIPMENT. THE DATA WAS ACCURATE AT TIME OF SURVEY TO A TOLERANCE OF ±5MM



2 342 ELIZABETH STREET FRONT ELEVATION



17-51 FOVEAUX STREET REAR ELEVATION
1:100



342 ELIZABETH STREET LEFT ELEVATION



5 17-51 FOVEAUX STREET RIGHT ELEVATION

SECOND SCHEDULE (4 NOTIFICATIONS) AS SEARCHED ON 24/04/2023 1. RESERVATIONS AND CONDITIONS IN THE CROWN GRANT(S) 2. LAND EXCLUDES THE ROAD(S) SHOWN IN DP 553194 3. PREMISES KNOWN AS 8 - 24 KIPPAX STREET, SURRY HILLS 4. I32839 LEASE TO SYDNEY ELECTRICITY OF PART BEING SUBSTATION NO.3164 TOGETHER WITH RIGHT OF WAY SHOWN IN PLAN WITH M695704. EXPIRES 31.8.2041 AK971351 LEASE OF LEASE I32839 TO BLUE ASSET PARTNER PTY LTD, ERIC ALPHA ASSET CORPORATION 1 PTY LTD, ERIC ALPHA ASSET CORPORATION 2 PTY LTD, ERIC ALPHA ASSET CORPORATION 3 PTY LTD & ERIC ALPHA ASSET CORPORATION 4 PTY LTD EXPIRES: SEE DEALING. CLAUSE 2.3 (b) (ii). AK971352 LEASE OF LEASE AK971351 TO BLUE OP PARTNER PTY LTD, ERIC ALPHA OPERATOR CORPORATION 1 PTY LTD, ERIC ALPHA OPERATOR CORPORATION 2 PTY LTD. ERIC ALPHA OPERATOR CORPORATION 3 PTY LTD & ERIC ALPHA OPERATOR CORPORATION 4 PTY LTD EXPIRES: SEE DEALING. CLAUSE 12.1 AK971502 MORTGAGE OF LEASE AK971351 TO ANZ FIDUCIARY SERVICES PTY LTD AK971571 CHANGE OF NAME AFFECTING LEASE 132839 LESSEE NOW ALPHA DISTRIBUTION MINISTERIAL HOLDING CORPORATION

A) SERVICES SHOWN HAVE BEEN DERIVED FROM VISUAL EVIDENCE APPARENT AT THE TIME OF SURVEY. SERVICES MAY EXIST WHICH ARE NOT SHOWN. THE RELEVANT SERVICE AUTHORITY SHOULD BE CONTACTED TO VERIFY THE EXISTENCE AND POSITION OF SERVICES PRIOR TO THE COMMENCEMENT OF ANY CONSTRUCTION OR EXCAVATION.

B) DIAMETER, HEIGHT & SPREAD OF TREES ARE APPROXIMATE ONLY.

C) LEVELS SHOWN ARE OF AUSTRALIAN HEIGHT DATUM.

ORIGIN OF LEVELS: PM53243 RL 18.302 (AHD), CLASS LC

D) USE STATED DIMENSIONS. DO NOT SCALE.

E) THESE NOTES FORM PART OF THIS PLAN AND CANNOT BE REMOVED.

F) NO COVENANTS AND/OR RESTRICTIONS HAVE BEEN INVESTIGATED BY C & A SURVEYORS PTY LTD.

DETAIL AND IDENTIFICATION SURVEY, FLOOR PLANS, ELEVATIONS & 3D MODEL OF LOT 3 ON DP547558 AT 8-24 KIPPAX STREET SURRY HILLS

THIS PLAN AND THE INFORMATION CONTAINED HEREIN REMAINS THE PROPERTY OF C & A SURVEYORS NSW PTY LTD. IT MUST NOT BE COPIED IN WHOLE OR PART, AND IS NOT TO BE USED FOR ANY PURPOSE OTHER THAN FOR THAT WHICH IT HAS BEEN PREPARED, WITHOUT WRITTEN CONSENT OF C & A SURVEYORS NSW PTY LTD. THIS PLAN HAS BEEN PREPARED FOR THE SOLE USE OF THE INSTRUCTING PARTY

C & A SURVEYORS NSW P/L
Ph: 9630 9299 Fax: 9638 1199
30 GROSE STREET,
PARRAMATTA NSW 2151
info@candasurveyors.com.au

www.candasurveyors.com.au

 DATUM:
 AHD
 SURVEYED BY:
 TS

 SURVEY DATE:
 26/04/2023
 DRAWN BY:
 DT

 DATE DRAWN:
 29/04/2023
 SCALE:
 1:100@A0

 REFERENCE:
 24874-23
 SHEET:
 31 OF 34






61-81 KIPPAX STREET FRONT ELEVATION

NOTE: THIS SURVEY WAS COMPLETED USING LASER SCANNING TECHNOLOGY AND

CONVENTIONAL SURVEY EQUIPMENT. THE DATA WAS ACCURATE AT TIME OF SURVEY



61-81 KIPPAX STREET RIGHT ELEVATION

SUBSTATION NO.3164 TOGETHER WITH RIGHT OF WAY SHOWN IN PLAN WITH M695704. EXPIRES 31.8.2041 AK971351 LEASE OF LEASE I32839 TO BLUE ASSET PARTNER PTY LTD, ERIC ALPHA ASSET CORPORATION 1 PTY LTD, ERIC ALPHA ASSET CORPORATION 2 PTY LTD, ERIC ALPHA ASSET CORPORATION 3 PTY LTD & ERIC ALPHA ASSET CORPORATION 4 PTY LTD EXPIRES: SEE DEALING. CLAUSE 2.3 (b) (ii). AK971352 LEASE OF LEASE AK971351 TO BLUE OP PARTNER PTY LTD, ERIC ALPHA OPERATOR CORPORATION 1 PTY LTD, ERIC ALPHA OPERATOR CORPORATION 2 PTY LTD, ERIC ALPHA OPERATOR CORPORATION 3 PTY LTD & ERIC ALPHA OPERATOR CORPORATION 4 PTY LTD EXPIRES: SEE DEALING. CLAUSE 12.1 AK971502 MORTGAGE OF LEASE AK971351 TO ANZ FIDUCIARY SERVICES PTY LTD AK971571 CHANGE OF NAME AFFECTING LEASE I32839 LESSEE NOW ALPHA DISTRIBUTION MINISTERIAL HOLDING CORPORATION

SECOND SCHEDULE (4 NOTIFICATIONS) AS SEARCHED ON 24/04/2023

1. RESERVATIONS AND CONDITIONS IN THE CROWN GRANT(S) LAND EXCLUDES THE ROAD(S) SHOWN IN DP 553194

PREMISES KNOWN AS 8 - 24 KIPPAX STREET, SURRY HILLS 4. I32839 LEASE TO SYDNEY ELECTRICITY OF PART BEING

A) SERVICES SHOWN HAVE BEEN DERIVED FROM VISUAL EVIDENCE APPARENT AT THE TIME OF SURVEY. SERVICES MAY EXIST WHICH ARE NOT SHOWN. THE RELEVANT SERVICE AUTHORITY SHOULD BE CONTACTED TO VERIFY THE EXISTENCE AND POSITION OF SERVICES PRIOR TO THE COMMENCEMENT OF ANY CONSTRUCTION OR EXCAVATION. B) DIAMETER, HEIGHT & SPREAD OF TREES ARE APPROXIMATE ONLY. C) LEVELS SHOWN ARE OF AUSTRALIAN HEIGHT DATUM. ORIGIN OF LEVELS: PM53243 RL 18.302 (AHD), CLASS LC D) USE STATED DIMENSIONS. DO NOT SCALE. E) THESE NOTES FORM PART OF THIS PLAN AND CANNOT BE REMOVED. F) NO COVENANTS AND/OR RESTRICTIONS HAVE BEEN INVESTIGATED

THIS PLAN AND THE INFORMATION CONTAINED HEREIN REMAINS THE PROPERTY OF C & A SURVEYORS NSW PTY LTD. IT MUST NOT BE COPIED IN WHOLE OR PART, AND IS NOT TO BE USED FOR ANY PURPOSE OTHER THAN FOR THAT WHICH IT HAS BEEN PREPARED. WITHOUT WRITTEN CONSENT OF C & A SURVEYORS NSW PTY LTD. THIS PLAN HAS BEEN PREPARED FOR THE SOLE USE OF THE INSTRUCTING PARTY

AUSTRALIAN HEIGHT DATUM

DIAMETER/HEIGHT/SPREAD

CONCRETE SURFACE

EDGE OF CONCRETE

EAVE & GUTTER

FLOOR LEVEL

INVERT LEVEL

NATURAL SURFACE

LAMP POLE

GARDEN

HYDRANT

**AWNING** 

DOOR

BENCH MARK

CONCRETE

AHD AWN

CONC

D/H/S

HYD

CS

C & A SURVEYORS NSW P/L Ph: 9630 9299 Fax: 9638 1199 30 GROSE STREET, PARRAMATTA NSW 2151 info@candasurveyors.com.au www.candasurveyors.com.au

TO A TOLERANCE OF ±5MM

**PAVERS** 

STAIRS

TEL

TK

WM

WS WT

POWER POLE

ROOF RIDGE

STOP VALVE

TELSTRA PIT

TOP OF KERB

TOP OF WALL

SERVICE VALVE

WATER METER

TOP OF WINDOW

WINDOW SILL

VEHICLE CROSSING

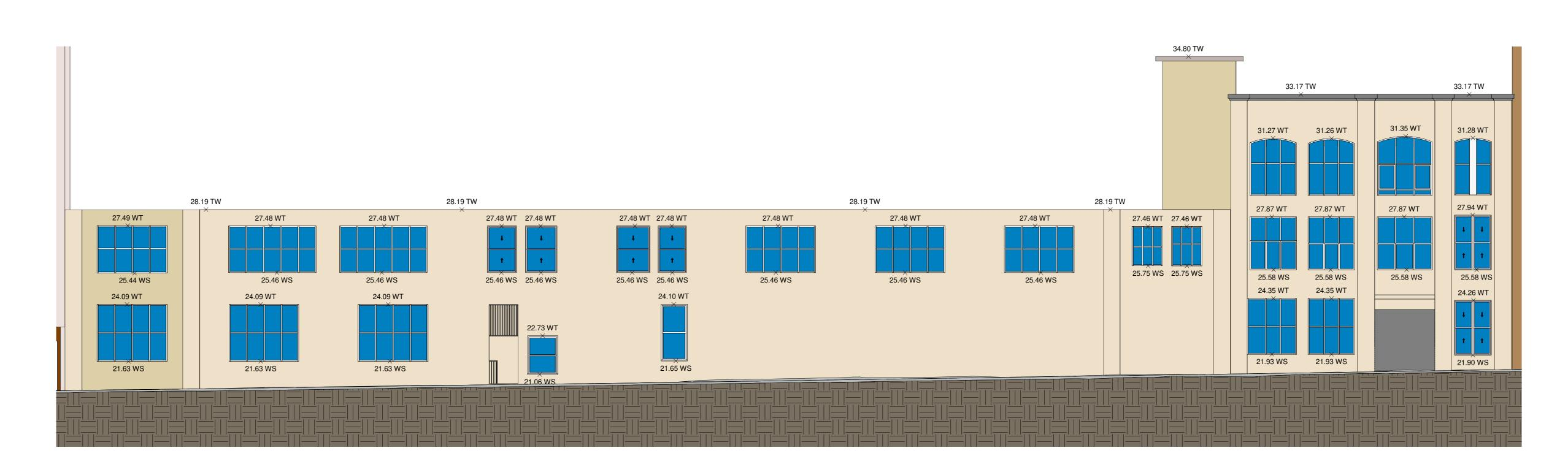
REDUCED LEVEL

SERVICE COVER

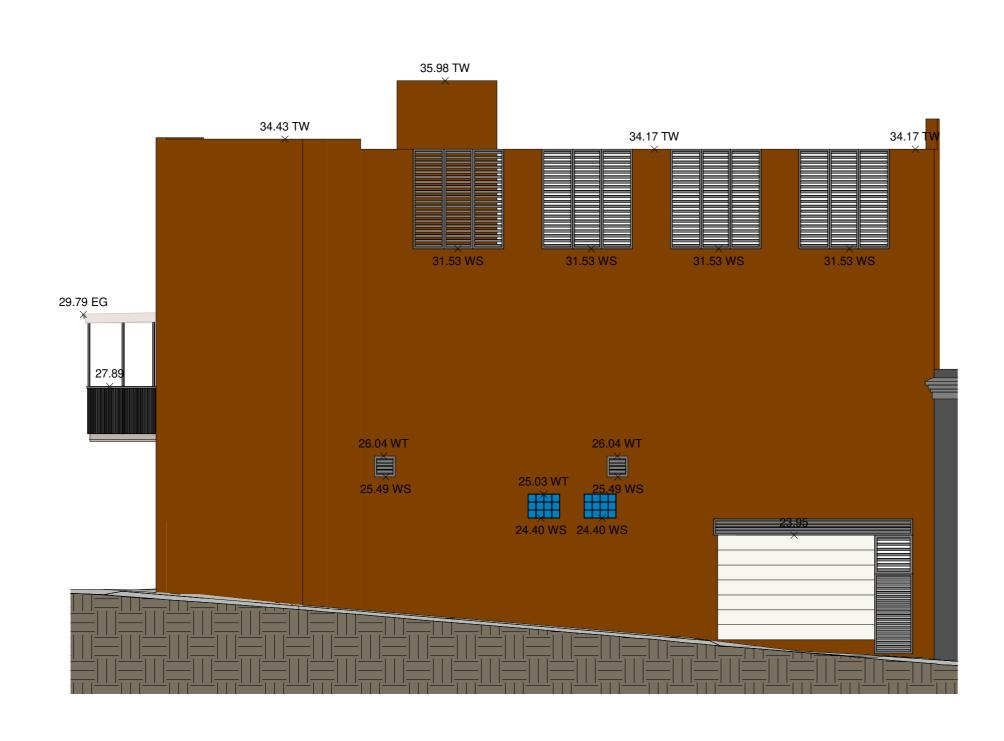
DETAIL AND IDENTIFICATION SURVEY, FLOOR PLANS, ELEVATIONS & 3D MODEL OF LOT 3 ON DP547558 AT 8-24 KIPPAX STREET SURRY HILLS

INSTRUC	CTING PARTY: 05/06/2023	
Revision No.	Description	Date
01	DETAIL/IDENT SURVEY, FLOOR PLANS, ELEVATIONS & 3D MODEL	09/05/2023
02		
03		
04		

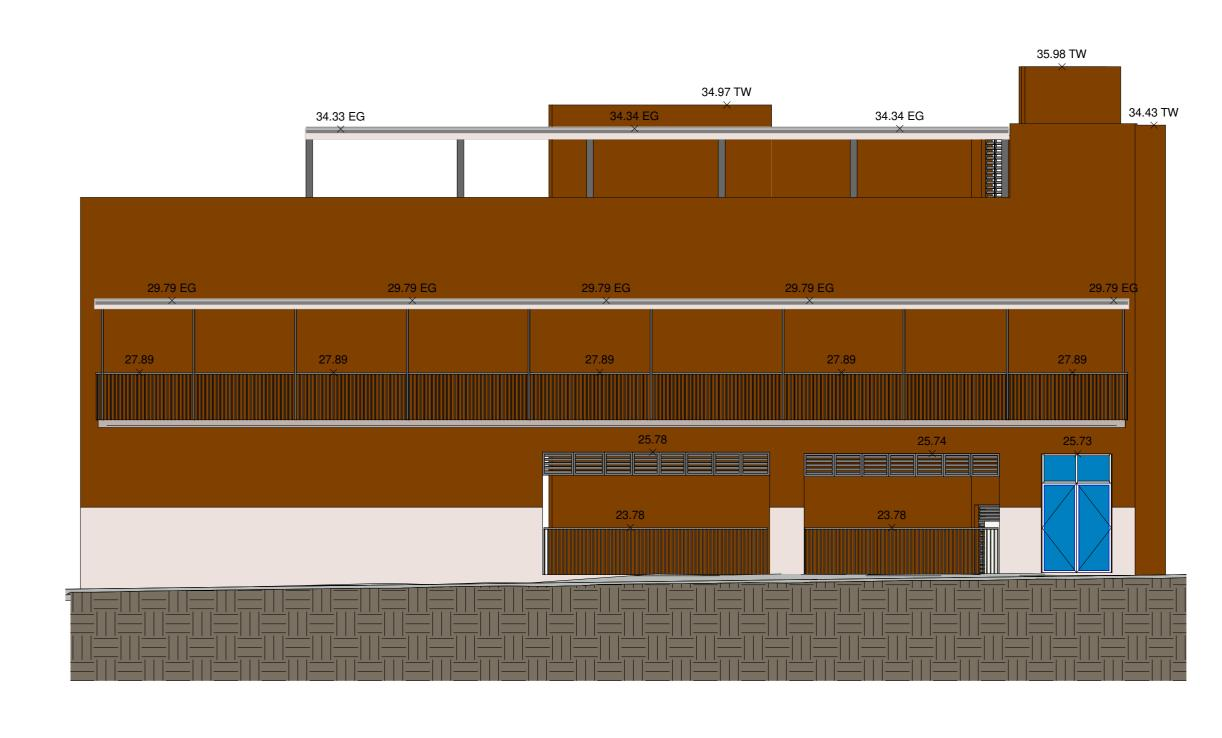
BY C & A SURVEYORS PTY LTD. AHD SURVEYED BY: TS DATUM: SURVEY DATE: 26/04/2023 | DRAWN BY: DATE DRAWN: 29/04/2023 | SCALE: 1:100@A0 \_\_\_\_ 24874-23 | SHEET:



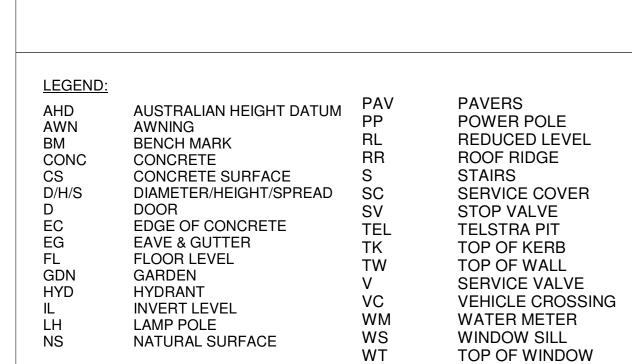
17-51 FOVEAUX STREET ELEVATION
1:100



324 ELIZABETH STREET REAR ELEVATION
1:100



3 324 ELIZABETH STREET RIGHT ELEVATION
1:100



THIS PLAN AND THE INFORMATION CONTAINED HEREIN REMAINS THE PROPERTY OF C & A SURVEYORS NSW PTY

WHICH IT HAS BEEN PREPARED. WITHOUT WRITTEN

HAS BEEN PREPARED FOR THE SOLE USE OF THE

INSTRUCTING PARTY

LTD. IT MUST NOT BE COPIED IN WHOLE OR PART, AND IS

CONSENT OF C & A SURVEYORS NSW PTY LTD. THIS PLAN

NOT TO BE USED FOR ANY PURPOSE OTHER THAN FOR THAT

**NOTE:** THIS SURVEY WAS COMPLETED USING LASER SCANNING TECHNOLOGY AND CONVENTIONAL SURVEY EQUIPMENT. THE DATA WAS ACCURATE AT TIME OF SURVEY TO A TOLERANCE OF ±5MM

C & A SURVEYORS NSW P/L
Ph: 9630 9299 Fax: 9638 1199
30 GROSE STREET,
PARRAMATTA NSW 2151
info@candasurveyors.com.au

www.candasurveyors.com.au

DETAIL AND IDENTIFICATION SURVEY, FLOOR PLANS, ELEVATIONS & 3D MODEL OF LOT 3 ON DP547558 AT 8-24 KIPPAX STREET SURRY HILLS

INSTRUCTING PARTY: 05/06/2023				
Revision No.	Description	Date		
01	DETAIL/IDENT SURVEY, FLOOR PLANS, ELEVATIONS & 3D MODEL	09/05/2023		
02				
03				
0.4				

SECOND SCHEDULE (4 NOTIFICATIONS) AS SEARCHED ON 24/04/2023 1. RESERVATIONS AND CONDITIONS IN THE CROWN GRANT(S) 2. LAND EXCLUDES THE ROAD(S) SHOWN IN DP 553194 3. PREMISES KNOWN AS 8 - 24 KIPPAX STREET, SURRY HILLS 4. I32839 LEASE TO SYDNEY ELECTRICITY OF PART BEING SUBSTATION NO.3164 TOGETHER WITH RIGHT OF WAY SHOWN IN PLAN WITH M695704. EXPIRES 31.8.2041 AK971351 LEASE OF LEASE I32839 TO BLUE ASSET PARTNER PTY LTD, ERIC ALPHA ASSET CORPORATION 1 PTY LTD, ERIC ALPHA ASSET CORPORATION 2 PTY LTD, ERIC ALPHA ASSET CORPORATION 3 PTY LTD & ERIC ALPHA ASSET CORPORATION 4 PTY LTD EXPIRES: SEE DEALING. CLAUSE 2.3 (b) (ii). AK971352 LEASE OF LEASE AK971351 TO BLUE OP PARTNER PTY LTD, ERIC ALPHA OPERATOR CORPORATION 1 PTY LTD, ERIC ALPHA OPERATOR CORPORATION 2 PTY LTD, ERIC ALPHA OPERATOR CORPORATION 3 PTY LTD & ERIC ALPHA OPERATOR CORPORATION 4 PTY LTD EXPIRES: SEE DEALING. CLAUSE 12.1 AK971502 MORTGAGE OF LEASE AK971351 TO ANZ FIDUCIARY SERVICES PTY LTD AK971571 CHANGE OF NAME AFFECTING LEASE I32839 LESSEE NOW

A) SERVICES SHOWN HAVE BEEN DERIVED FROM VISUAL EVIDENCE APPARENT AT THE TIME OF SURVEY. SERVICES MAY EXIST WHICH ARE NOT SHOWN. THE RELEVANT SERVICE AUTHORITY SHOULD BE CONTACTED TO VERIFY THE EXISTENCE AND POSITION OF SERVICES PRIOR TO THE COMMENCEMENT OF ANY CONSTRUCTION OR EXCAVATION.

B) DIAMETER, HEIGHT & SPREAD OF TREES ARE APPROXIMATE ONLY.

C) LEVELS SHOWN ARE OF AUSTRALIAN HEIGHT DATUM.

ORIGIN OF LEVELS: PM53243 RL 18.302 (AHD), CLASS LC

D) USE STATED DIMENSIONS. DO NOT SCALE.

E) THESE NOTES FORM PART OF THIS PLAN AND CANNOT BE REMOVED.

F) NO COVENANTS AND/OR RESTRICTIONS HAVE BEEN INVESTIGATED

ALPHA DISTRIBUTION MINISTERIAL HOLDING CORPORATION

DATUM: AHD SURVEYED BY: TS
SURVEY DATE: 26/04/2023 DRAWN BY: DT
DATE DRAWN: 29/04/2023 SCALE: 1:100@A0
REFERENCE: 24874-23 SHEET: 33 OF 34

